Appendix 5 Mine Site Stormwater Permit Application Support Drawings

Errata Sheet

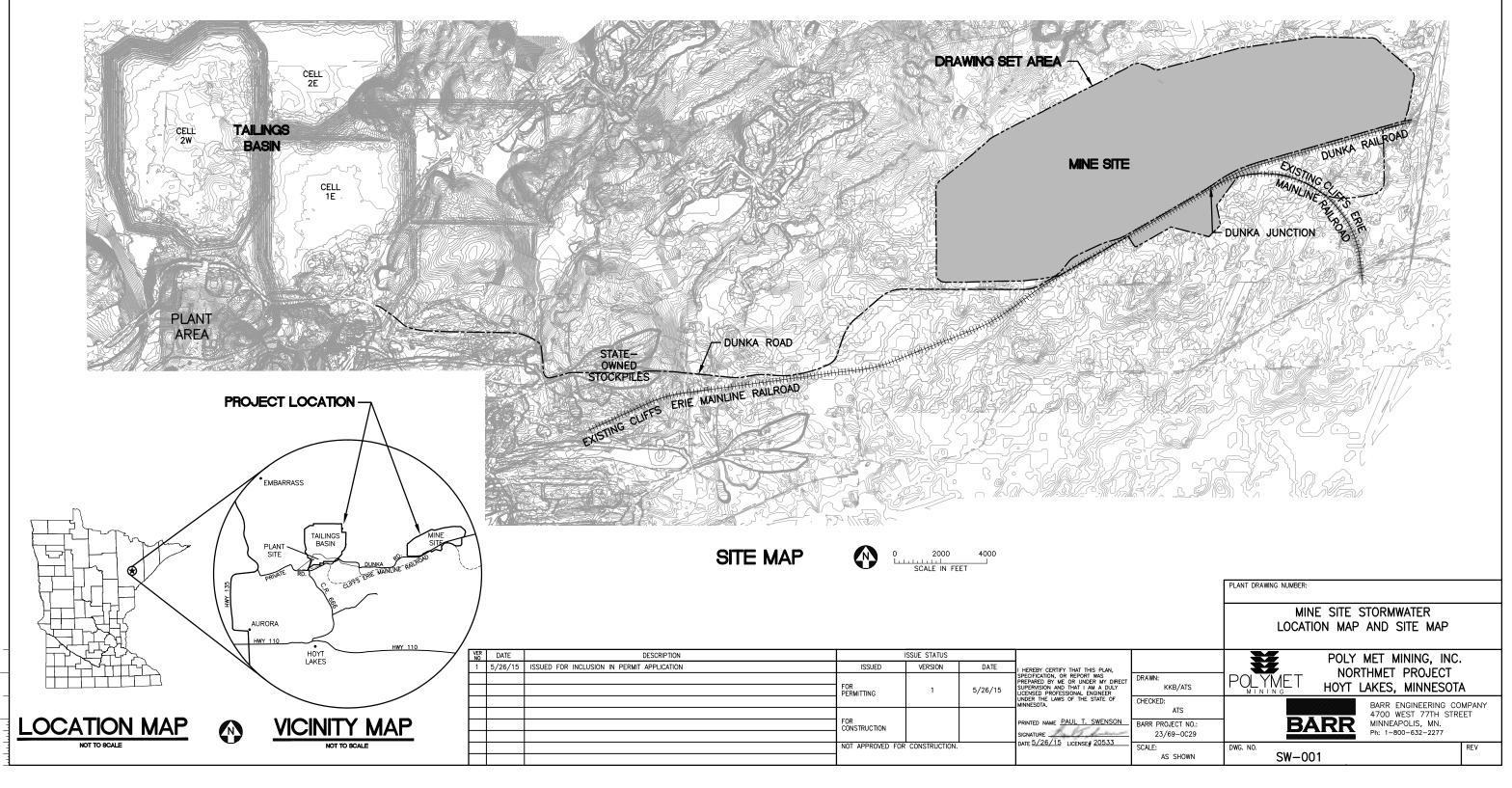
Poly Met Mining, Inc. NorthMet Project

Permit Application Support Drawings: Mine Site Stormwater July 2016 (version 2)

Engineering design is currently in progress. The table below lists changes that have been identified to-date and have not yet been incorporated in the attached permit application support drawings within this set. Final design will incorporate these changes along with additional site-specific information (e.g., supplementary geotechnical data); therefore, additional adjustments may be made during final design that will be incorporated into the final design drawing set.

Drawing Sheet(s)	Change
Global change to all sheets, as needed	The terminology "mine drainage" as noted in these drawings will be changed to "mine water".
SW-003, SW-004, SW-005, SW-006, SW-031	Temporary sedimentation basins or stormwater infiltration basins may be added to meet construction stormwater requirements. There is currently an infiltration basin shown on the Waste Water Treatment Facility drawings between the Ore Surge Pile and the Rail Transfer Hopper that is not shown on this Mine Site Stormwater drawing set. These construction stormwater features require additional site-specific data and will be evaluated in final design.

POLY MET MINING, INC. NORTHMET PROJECT PERMIT APPLICATION SUPPORT DRAWINGS MINE SITE STORMWATER HOYT LAKES, MINNESOTA



---1000----

PROPOSED CONTOUR - MAJOR

PROPOSED CONTOUR - MINOR

PROPOSED STORMWATER DRAIN

PROPOSED ACCESS ROADS

SURFACE DRAINAGE

----- WATER EDGE/CREEK CENTER LINE

EXISTING ROAD

----R/W--- RIGHT OF WAY

---- MINE SITE BOUNDARY

EXISTING STRUCTURES

- PROPERTY LINE

WETLAND BOUNDARY

NOTES

 $-\!\!\!-\!\!\!-$ OE $-\!\!\!\!-\!\!\!-$ EXISTING OVERHEAD ELECTRIC

--- UE --- EXISTING UNDERGROUND ELECTRIC

> EXISTING CULVERT

PROPOSED MINE DRAINAGE CULVERT

ABBREVIATIONS

COORDINATE SYSTEM IS MINNESOTA STATE PLANE NORTH ZONE, NAD83.

2. ELEVATIONS ARE BASED ON MEAN SEA LEVEL (MSL), NAVD88.

3. EXISTING TOPOGRAPHIC INFORMATION SHOWN ON THE DRAWINGS WAS PREPARED BY AEROMETRIC, INC. FROM LIDAR DATA COLLECTED ON

4. CULVERT DIMENSIONS ARE PRELIMINARY. FINAL DIMENSIONS SHALL BE DETERMINED DURING FINAL DESIGN.

5. THE BEDROCK PROFILES SHOWN ON THESE DRAWINGS REPRESENT THE BEST AVAILABLE INFORMATION FOR PLANNING PURPOSES. THE BEDROCK SURFACE FROM WHICH THE PROFILES ARE EXTRACTED IS A THREE—DIMENSIONAL, MODELED SURFACE THAT RESULTED FROM DEDUCTING THE DEPTH TO BEDROCK IDENTIFIED ON LOGS OF BORINGS CONDUCTED AT THE MINE SITE FROM THE LIDAR TOPOGRAPHIC GROUND SURFACE MODEL. THE RESULTING DATA WAS THEN MODELED IN GIS SOFTWARE TO DEVELOP A THREE—DIMENSIONAL BEDROCK SURFACE. THE PROFILES SHOW SIGNIFICANT DETAIL IN LOCAL ELEVATIONS, WHICH MAY OR MAY NOT ACTUALLY EXIST. THE BEDROCK SURFACE PROFILES SHOULD BE TAKEN AS REPRESENTATIVE, BUT NOT NECESSARILY PRECISE.

CATEGORY 1 WASTE ROCK STOCKPILE
CATEGORY 2/3 WASTE ROCK STOCKPILE
CENTERLINE
CENTRAL PUMPING STATION
THE MEDIAN PARTICLE DIAMETER OF A PARTICLESIZE
DISTRIBUTION; THE SIZE AT WHICH 50% OF THE
PARTICLES IN THE MATERIAL PARTICLE SIZE
DISTRIBUTION CURVE ARE SMALLER
ELEVATION
INVERT CATEGORY 1 STOCKPILE CATEGORY 2/3 STOCKPILE

CL CPS D50

ROMAN NUMERALS FOR RIPRAP CLASSIFICATION KILOVOLT LINEAR FEET III, IV, V

EL
INV
I, I, II
kV
LF
MP
NWL
RCP
O.C.
OSLA
PVI
SWPPP
TWP MINNESOTA POWER
NORMAL WATER LEVEL
REINFORCED CONCRETE PIPE
ON CENTER

ON CENTER
OVERBURDEN STORAGE AND LAYDOWN AREA
POINT OF VERTICAL
STORMWAITER POLLUTION PREVENTION PLAN
TREATED WATER PIPELINE
WASTE WATER TREATMENT FACILITY

WWTF

(E) (W) EAST

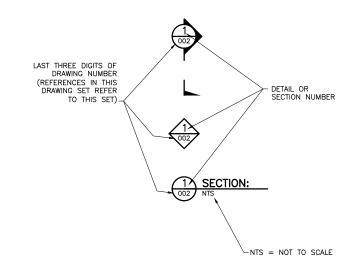
SHEET INDEX

SHEET NO. TITLE

GENERAL DRAWINGS

SW-001		LOCATION MAP AND SITE MAP
SW-002		LEGEND AND SHEET INDEX
SW-003		SITE DRAINAGE PLAN MINE YEAR 1
		SITE DRAINAGE PLAN MINE YEAR 11
SW-005		SITE DRAINAGE PLAN MINE YEAR 20
SW-006		SHEET LOCATION MAP
SW-007		TYPICAL DIKES AND DITCHES CROSS SECTIONS
SW-008		SEDIMENTATION POND A GRADING PLAN AND DETAILS
SW-009		SEDIMENTATION POND B GRADING PLAN AND DETAILS
		SEDIMENTATION POND C-EAST GRADING PLAN AND DETAILS
		SEDIMENTATION POND C-WEST GRADING PLAN AND DETAILS
		SEDIMENTATION POND D GRADING PLAN AND DETAILS
SW-013		NORTH DIKE AND DITCH PLAN AND PROFILE STATION 10+00N - 38+50N
SW-014		NORTH DIKE AND DITCH PLAN AND PROFILE STATION 38+50N - 66+50N
SW-015		NORTH DIKE AND DITCH PLAN AND PROFILE STATION 66+50N - 94+00N
SW-016		NORTH DIKE AND DITCH PLAN AND PROFILE STATION 94+00N - 122+00N
SW-017		
		NORTH DIKE AND DITCH PLAN AND PROFILE STATION 146+00N - 162+00N
		NORTH DIKE AND DITCH PLAN AND PROFILE STATION 162+00N - 183+00N
SW-020		SOUTH DIKE AND DITCH PLAN AND PROFILE STATION 10+00S - 22+95S
SW-021		DITCH B PLAN AND PROFILE STATION 0+00B - 17+50B
SW-022		DITCH B PLAN AND PROFILE STATION 17+50B - 35+00B
SW-023		DITCH C(E) PLAN AND PROFILE STATION 0+00C(E) - 19+64C(E)
SW-024	STORMWATER [DITCH C(W) PLAN AND PROFILE STATION 0+00C(W) - 18+00C(W)
SW-025	STORMWATER [DITCH C(W) PLAN AND PROFILE STATION 18+00C(W) - 34+50C(W)
SW-026	STORMWATER D	DITCH C(W) PLAN AND PROFILE STATION 35+00C(W) - 55+00C(W)
SW-027		DITCH C(W) PLAN AND PROFILE STATION 55+00C(W) - 75+00C(W)
SW-028		DITCH C(W) PLAN AND PROFILE STATION 75+00C(W) - 94+60C(W)
		DITCH C(W) PLAN AND PROFILE STATION 95+00C(W) - 124+35C(W)
		DITCH D PLAN AND PROFILE STATION 95+000(W) = 124+550(W)
SW-030		DIKES, DITCHES, AND PONDS CLOSURE PLAN
311 031	STORWIN ATER L	SINCES, BITCHES, AND TONDS GEOSGINE FEAT

DRAWING NUMBERING



MINE SITE STORMWATER LEGEND AND SHEET INDEX

BARR

SW-002

POLY MET MINING, INC. NORTHMET PROJECT

HOYT LAKES, MINNESOTA

MINNEAPOLIS, MN.

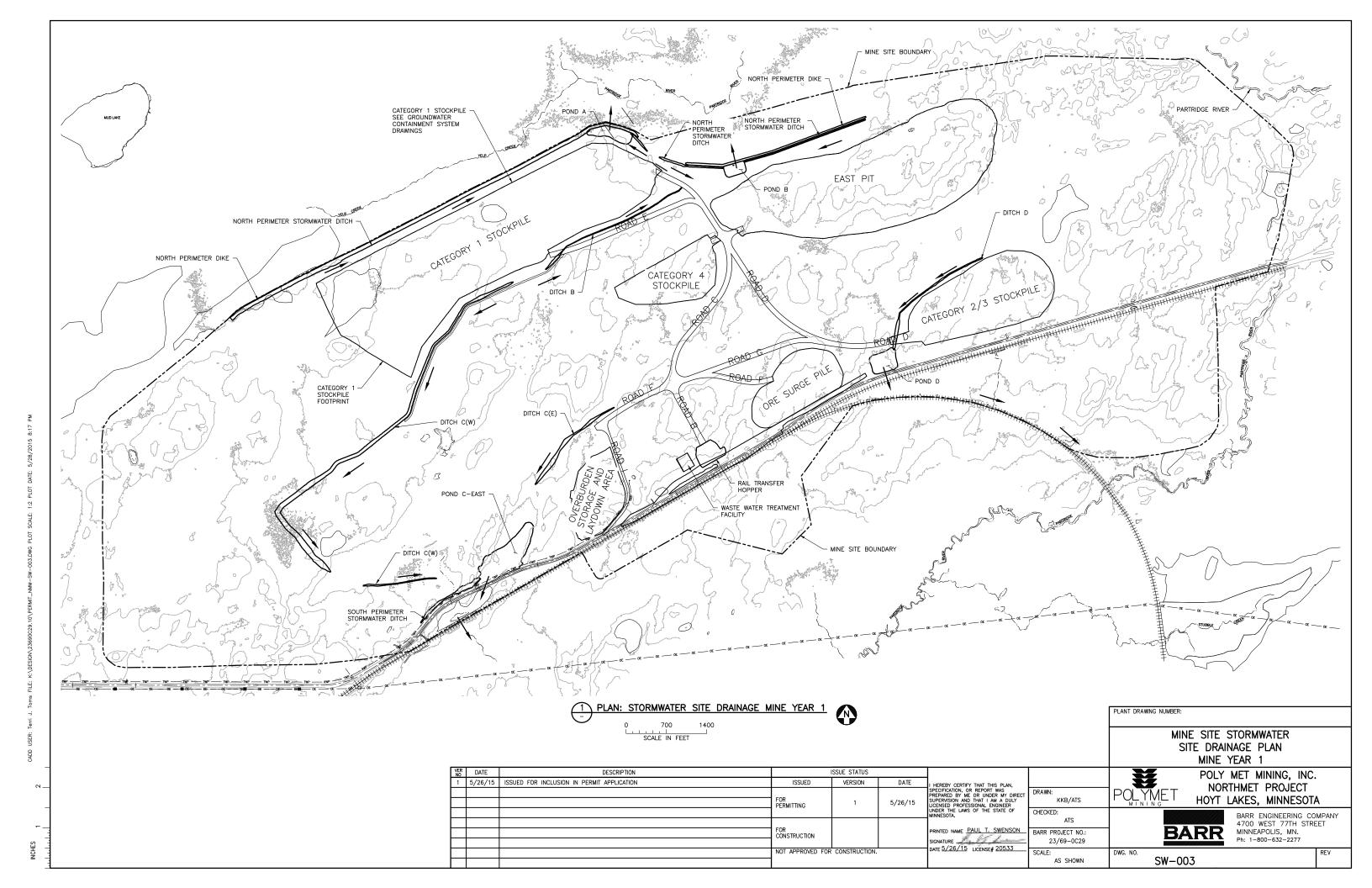
Ph: 1-800-632-2277

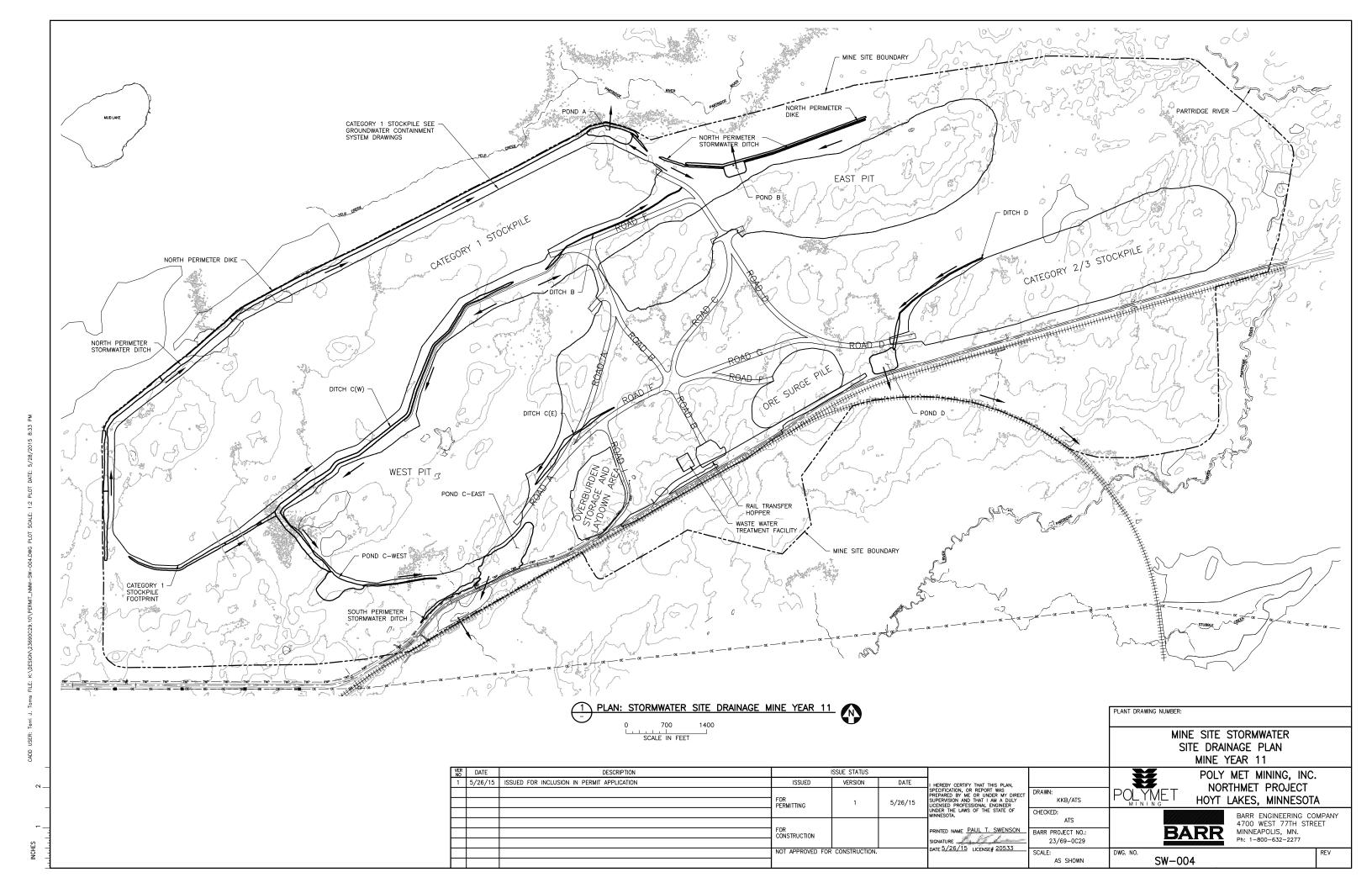
BARR ENGINEERING COMPANY 4700 WEST 77TH STREET

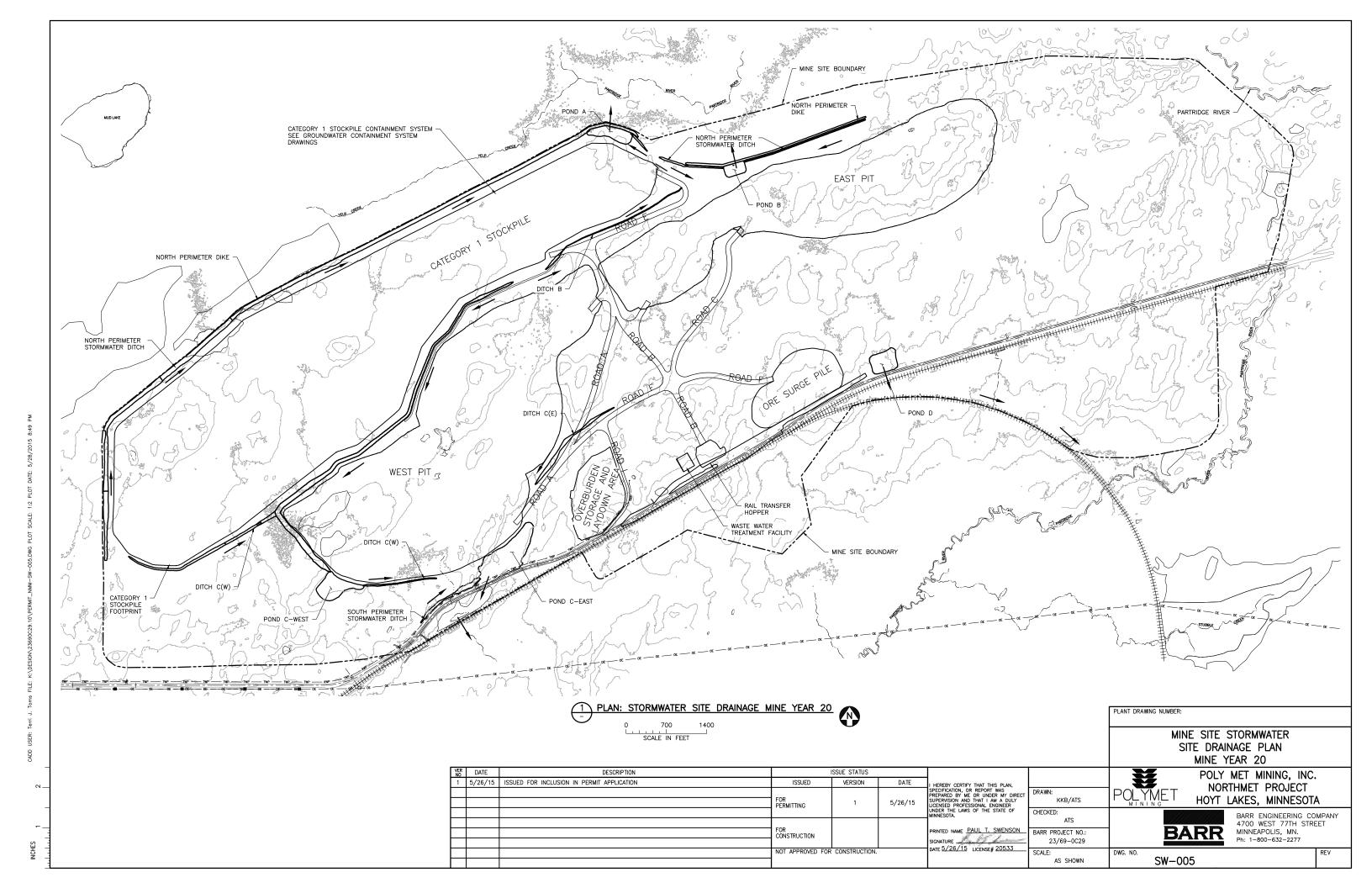
PLANT DRAWING NUMBER:

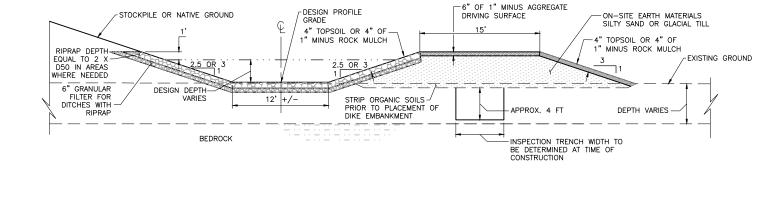
POLYME

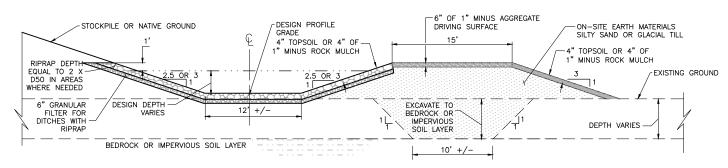
VER NO	DATE	DESCRIPTION	ISSUE STATUS				
1	5/26/15	ISSUED FOR INCLUSION IN PERMIT APPLICATION	ISSUED	VERSION	DATE	I HEREBY CERTIFY THAT THIS PLAN.	
			FOR PERMITTING	1	E /06 /15	SPECIFICATION, OR REPORT WAS PREPARED BY ME OR UNDER MY DIRECT SUPERVISION AND THAT I AM A DULY LICENSED PROFESSIONAL ENGINEER	DRAWN: KKB/ATS
			1 21111111110			UNDER THE LAWS OF THE STATE OF MINNESOTA.	CHECKED:
			FOR CONSTRUCTION			PRINTED NAME PAUL T. SWENSON SIGNATURE	ATS BARR PROJECT NO.: 23/69-0C29
			NOT APPROVED FOR CONSTRUCTION.			DATE 5/26/15 LICENSE# 20533	SCALE: AS SHOWN
							AS SHOWN





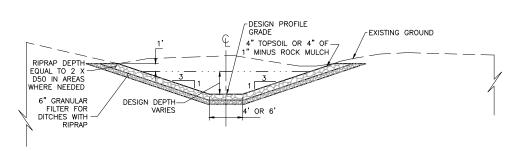






SECTION: TYPICAL PERIMETER DIKE AND DITCH WITHOUT SEEPAGE CUTOFF TRENCH





3 SECTION: TYPICAL INTERIOR DITCH

SCALE IN FEET

- 1. DITCHES NOT REQUIRING RIPRAP WILL BE CONSTRUCTED WITH NATIVE SOILS AND EITHER 4" TOPSOIL OR 4" OF 1" MINUS ROCK MULCH TO DESIGN PROFILE GRADE.
- 2. RESTORE ALL DISTURBED AREAS NOT STABILIZED WITH RIPRAP IN ACCORDANCE WITH THE SWPPP.
- 3. DESIGN DEPTH ESTABLISHED IN FINAL DESIGN OR IN FIELD. TOP OF DIKE TO FLOWLINE OF DITCH SHALL PROVIDE 1 FOOT OF FREEBOARD FROM DESIGN DEPTH.
- 4. INSPECTION TRENCH TO BE CONSTRUCTED ALONG ENTIRE LENGTH OF PERIMETER DIKES WHERE NON-ORGANIC
- 5. PERIMETER DITCH AND DIKE ALONG THE NORTH SIDE OF THE CATEGORY 1 STOCKPILE (STATION 10+00 TO 143+53) SHALL HAVE 2.5H:1V SIDE SLOPES. ALL OTHER DITCHES AND DIKES SHALL HAVE SIDE SLOPES OF 3H:1V.

MINE SITE STORMWATER TYPICAL DIKES AND DITCHES CROSS SECTIONS

PLANT DRAWING NUMBER:

KKB/ATS

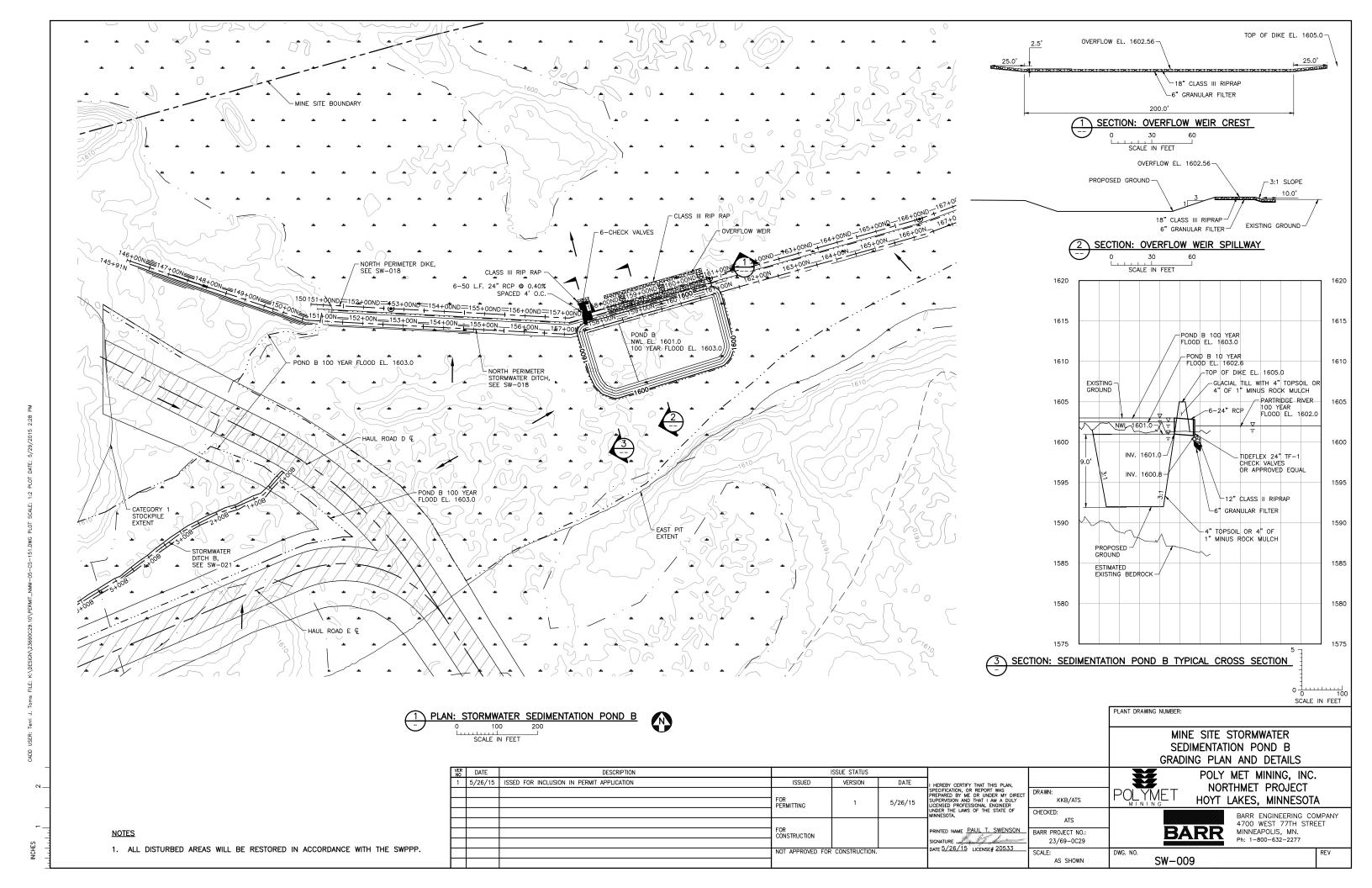
ATS

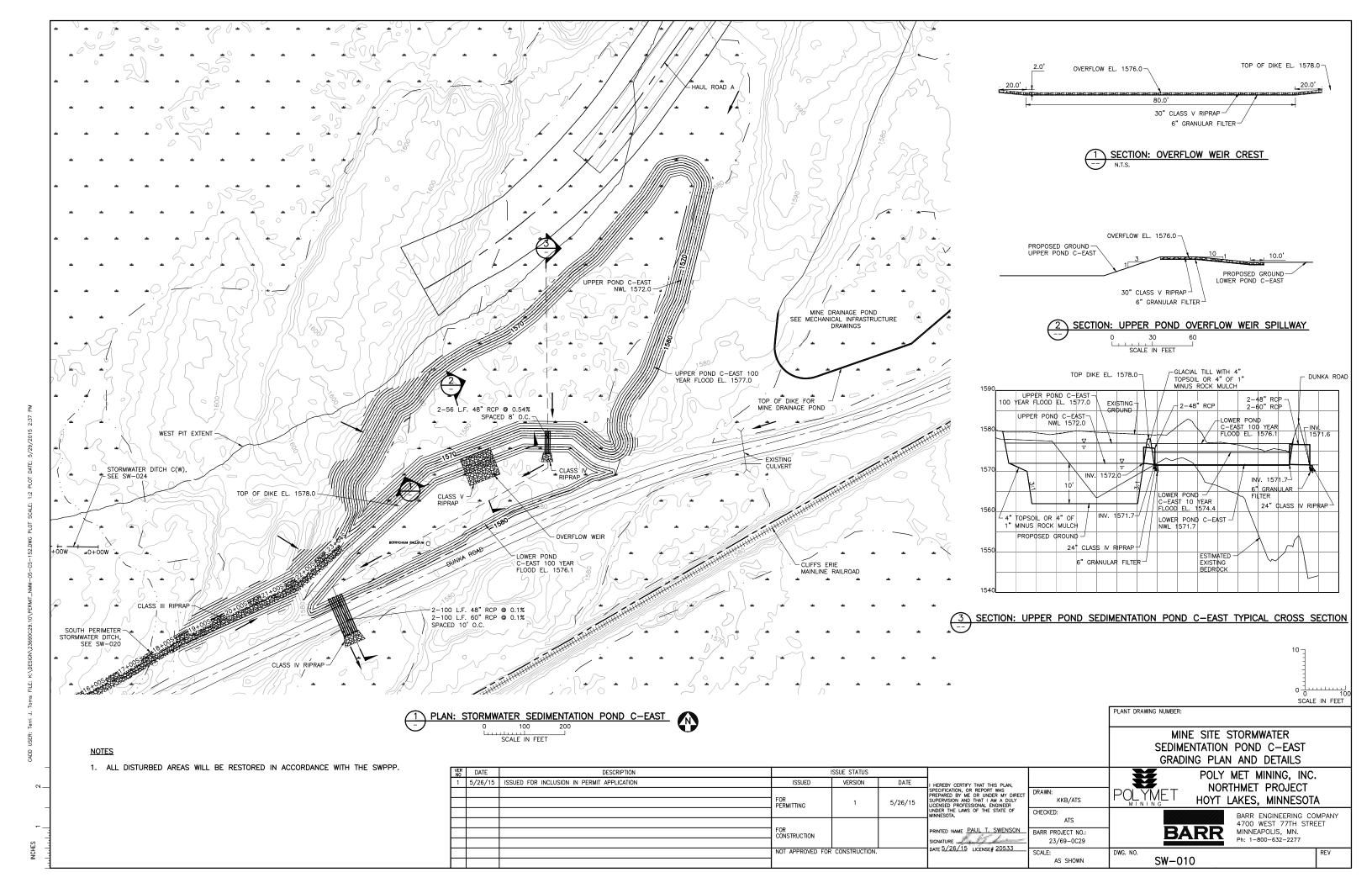
23/69-0029

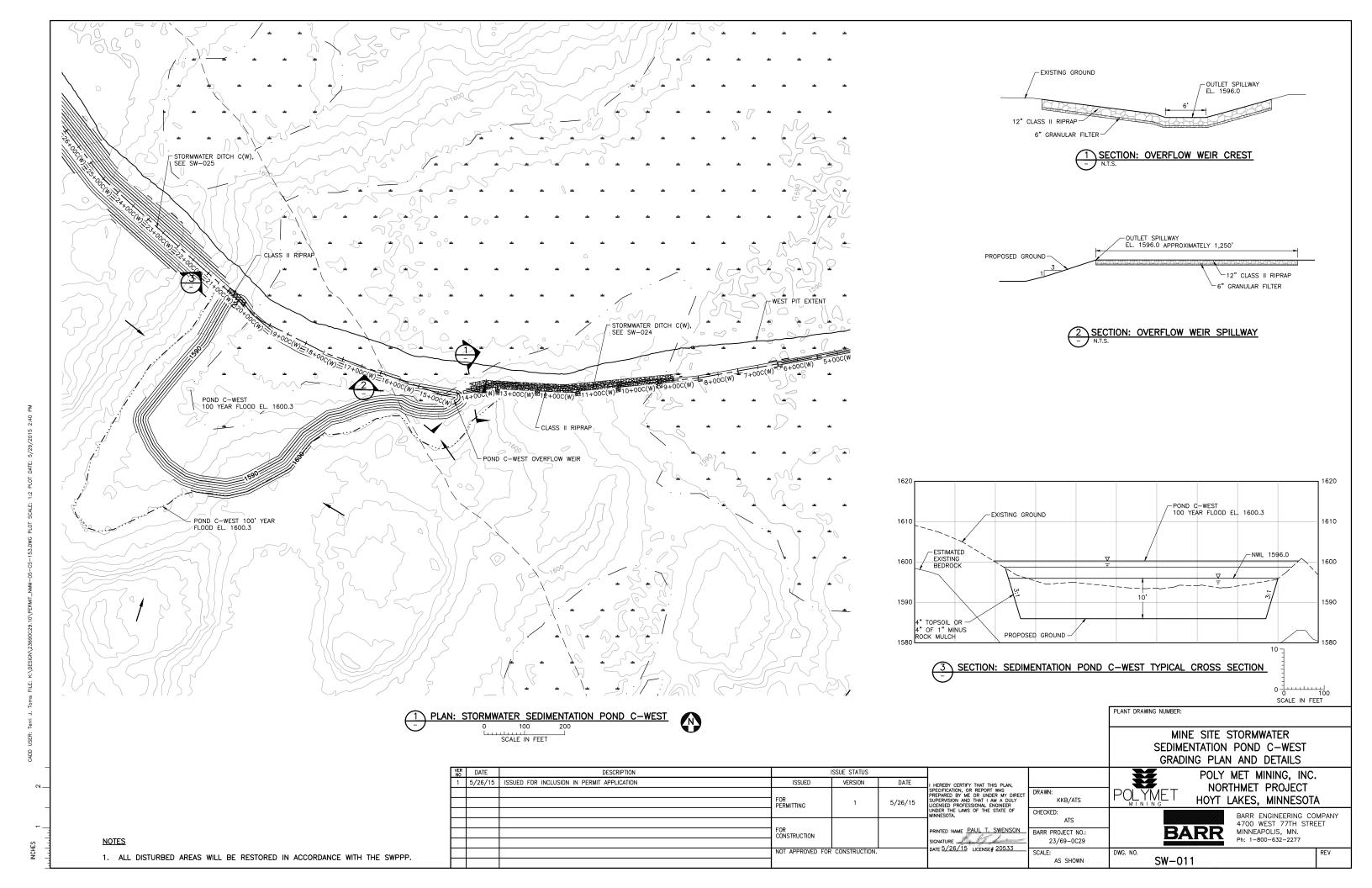
AS SHOWN

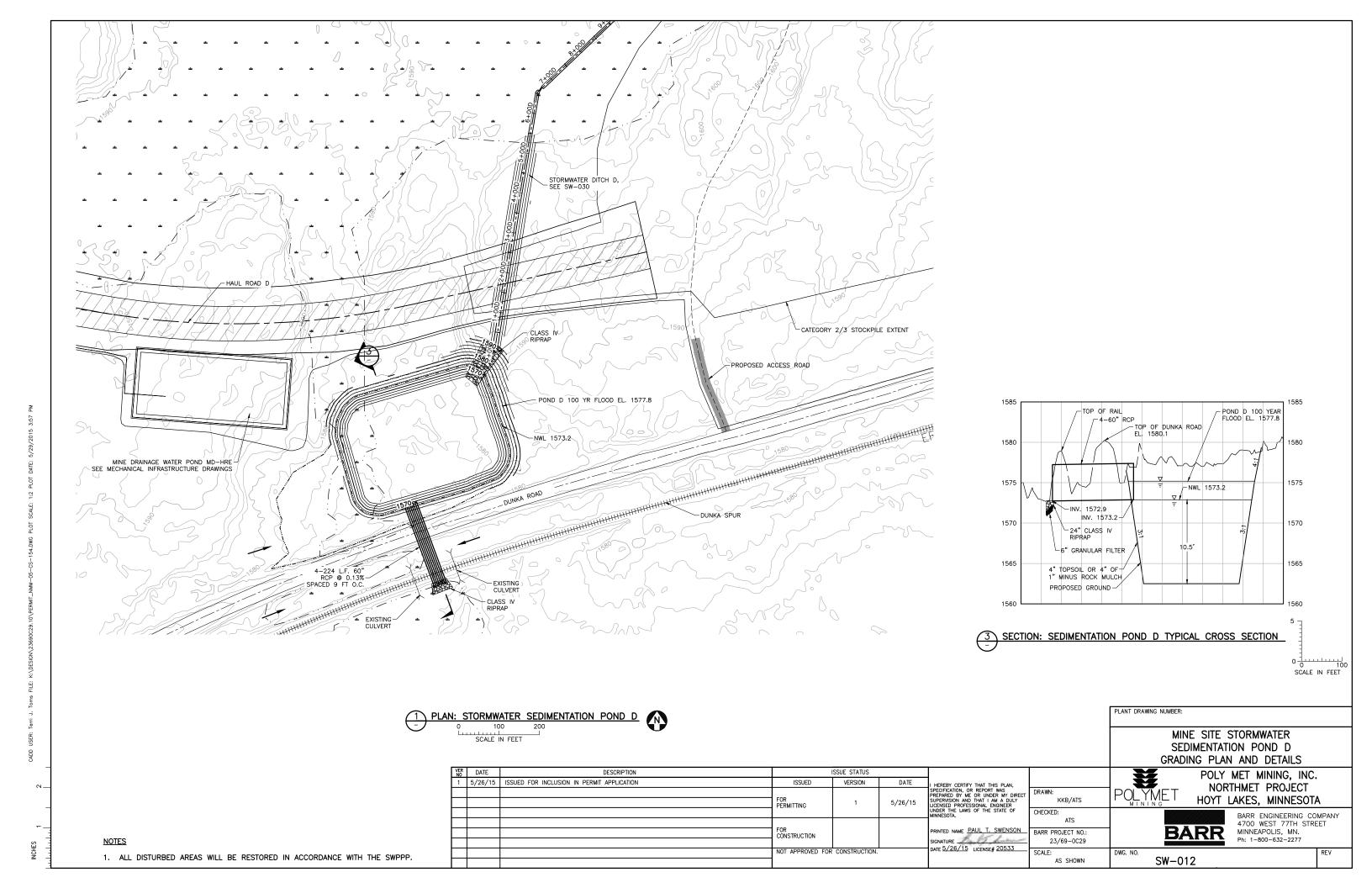
VER DATE DESCRIPTION ISSUE STATUS 1 5/26/15 ISSUED FOR INCLUSION IN PERMIT APPLICATION HEREBY CERTIFY THAT THIS PLAN, SPECIFICATION, OR REPORT WAS SERVED AND THAT I AM A DULY CIENTED PROFESSIONAL ENGINEER UNDER THE LAWS OF THE STATE OF JUNISTEATS. ISSUED VERSION DATE DRAWN: FOR PERMITTING 5/26/15 CHECKED: FOR CONSTRUCTION RINTED NAME PAUL T. SWENSON BARR PROJECT NO.: SIGNATURE DATE 5/26/15 LICENSE# 20533 NOT APPROVED FOR CONSTRUCTION.

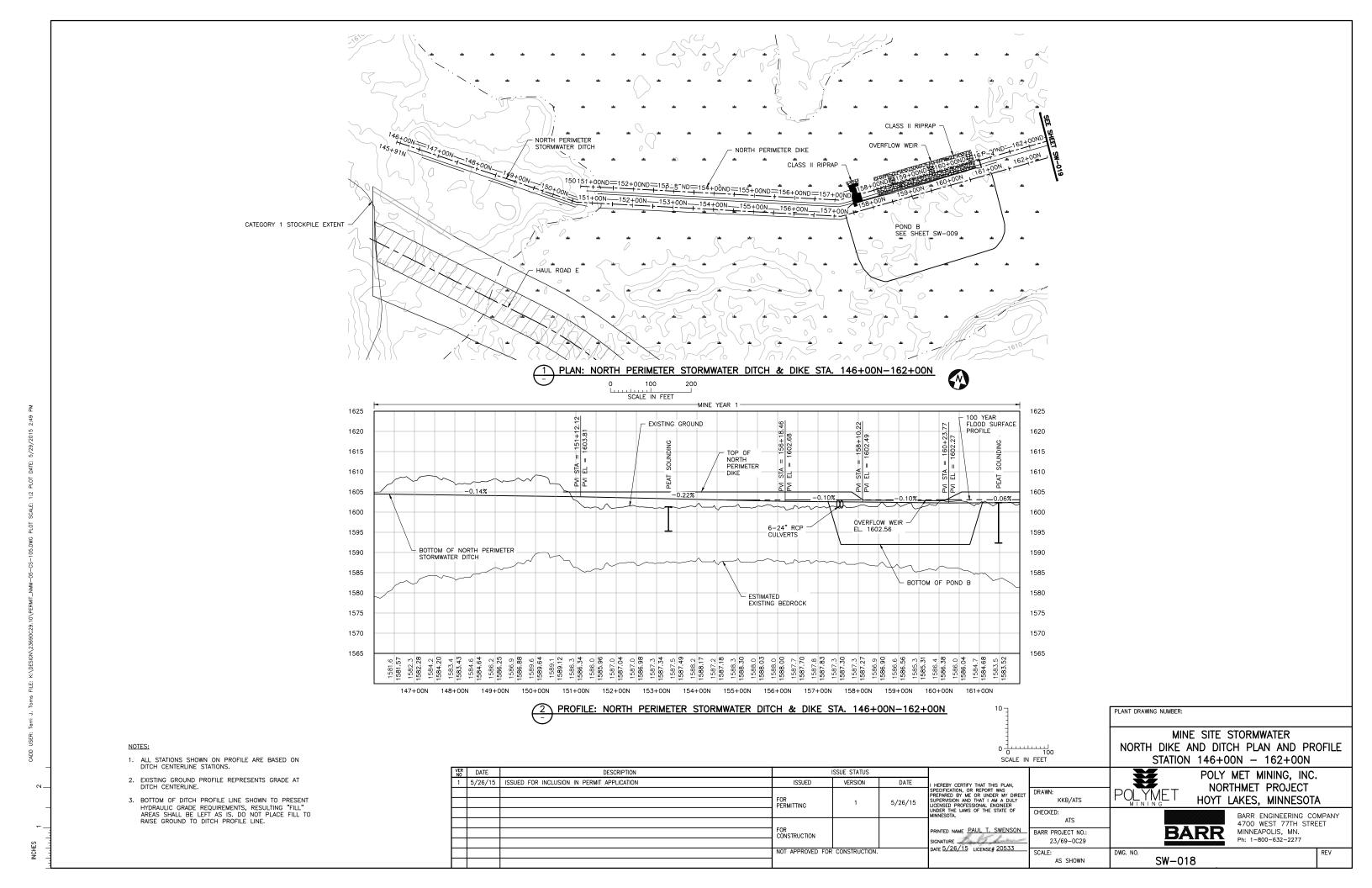
POLY MET MINING, INC. NORTHMET PROJECT POLYMET HOYT LAKES, MINNESOTA BARR ENGINEERING COMPANY 4700 WEST 77TH STREET BARR MINNEAPOLIS, MN. Ph: 1-800-632-2277 SW-007

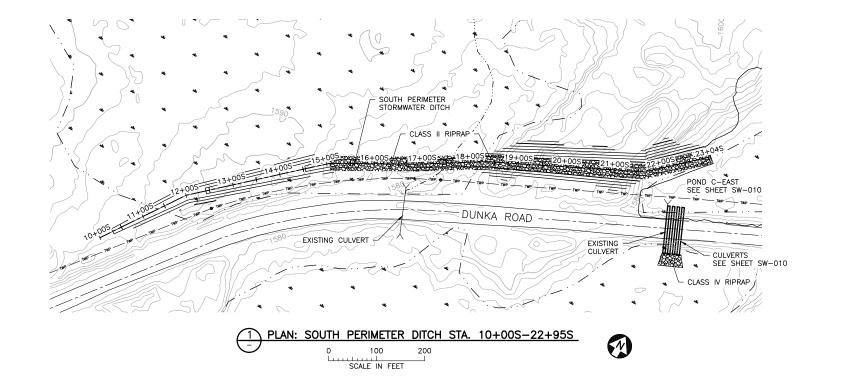


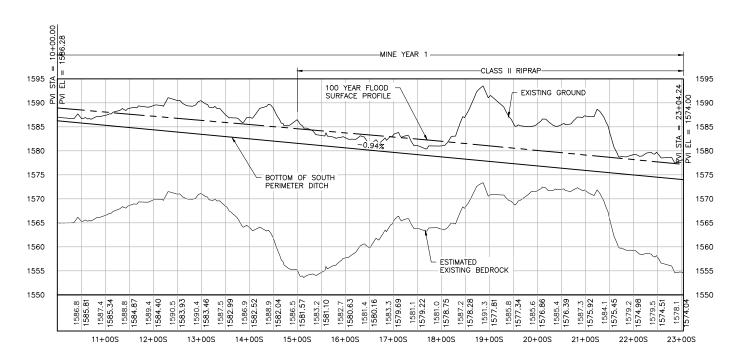












NOTES:

- ALL STATIONS SHOWN ON PROFILE ARE BASED ON DITCH CENTERLINE STATIONS.
- 2. EXISTING GROUND PROFILE REPRESENTS GRADE AT DITCH CENTERLINE.

PROFILE: SOUTH PERIMETER DITCH STA. 10+00S-22+95S

SCALE IN FEET

Γ	VER DATE	DESCRIPTION	ISSUE STATUS				
Γ	1 5/26/15	ISSUED FOR INCLUSION IN PERMIT APPLICATIONS	ISSUED	VERSION	DATE	I HEREBY CERTIFY THAT THIS PLAN.	
F			FOR PERMITTING	1	5/26/15	SPECIFICATION, OR REPORT WAS PREPARED BY ME OR UNDER MY DIRECT SUPERVISION AND THAT I AM A DULY LICENSED PROFESSIONAL ENGINEER UNDER THE LAWS OF THE STATE OF MINNESOTA.	DRAWN: KKB/ATS
			1				CHECKED:
							ATS
			FOR CONSTRUCTION			PRINTED NAME PAUL T. SWENSON	BARR PROJECT NO.:
L						SIGNATURE	23/69-0029
			NOT APPROVED FOR CONSTRUCTION.			DATE 2/ 20/ 13 LICENSE# 20333	SCALE:
Γ							AS SHOWN

MINE SITE STORMWATER SOUTH DIKE AND DITCH PLAN AND PROFILE STATION 10+00S - 22+95S



PLANT DRAWING NUMBER:


POLY MET MINING, INC. NORTHMET PROJECT HOYT LAKES, MINNESOTA

BARR

SW-020

BARR ENGINEERING COMPANY 4700 WEST 77TH STREET MINNEAPOLIS, MN.

Ph: 1-800-632-2277



WEST PIT EXTENT

POND C-WEST SEE SHEET SW-011

1610

1605 1600

1595

1590

1585

1580

1575 1570

PLANT DRAWING NUMBER:

POLYME

KKB/ATS

BARR PROJECT NO .:

23/69-0029

AS SHOWN

CHECKED:

MINE SITE STORMWATER DITCH C(W) PLAN AND PROFILE

STATION 18+00C(W) - 34+50C(W)

BARR

SW-025

POLY MET MINING, INC.

NORTHMET PROJECT

HOYT LAKES, MINNESOTA

MINNEAPOLIS, MN.

Ph: 1-800-632-2277

BARR ENGINEERING COMPANY 4700 WEST 77TH STREET

CLASS II RIPRAP

1+00C(W)=33+00C(W)=31+00C(W)=30+00C(W)=29+00C(W)=29+00C(W)=27+00C(W)=28+00C(W)=28+00C(W)=28+00C(W)=28+00C(W)=28+00C(W)=28+00C(W)=28+00C(W)=28+00C(W)=28+00C(W)=28+00C(W)=28+00C(W)=28+00C(W)=28+00C(W)=28+00C(W)=28+00C(W)=28+00C(W)=28+00C(W)=28+00C(W)=28+00C(W)=28+00C(W)=28+00C(W)=28+00C(W)=28+00C(W)=28+00C(W)=28+00C(W)=28+00C(W)=28+00C(W)=28+00C(W)=28+00C(W)=28+00C(W)=28+00C(W)=28+00C(W)=28+00C(W)=28+00C(W)=28+00C(W)=28+00C(W)=28+00C(W)=28+00C(W)=28+00C(W)=28+00C(W)=28+00C(W)=28+00C(W)=28+00C(W)=28+00C(W)=28+00C(W)=28+00C(W)=28+00C(W)=28+00C(W)=28+00C(W)=28+00C(W)=28+00C(W)=28+00C(W)=28+00C(W)=28+00C(W)=28+00C(W)=28+00C(W)=28+00C(W)=28+00C(W)=28+00C(W)=28+00C(W)=28+00C(W)=28+00C(W)=28+00C(W)=28+00C(W)=28+00C(W)=28+00C(W)=28+00C(W)=28+00C(W)=28+00C(W)=28+00C(W)=28+00C(W)=28+00C(W)=28+00C(W)=28+00C(W)=28+00C(W)=28+00C(W)=28+00C(W)=28+00C(W)=28+00C(W)=28+00C(W)=28+00C(W)=28+00C(W)=28+00C(W)=28+00C(W)=28+00C(W)=28+00C(W)=28+00C(W)=28+00C(W)=28+00C(W)=28+00C(W)=28+00C(W)=28+00C(W)=28+00C(W)=28+00C(W)=28+00C(W)=28+00C(W)=28+00C(W)=28+00C(W)=28+00C(W)=28+00C(W)=28+00C(W)=28+00C(W)=28+00C(W)=28+00C(W)=28+00C(W)=28+00C(W)=28+00C(W)=28+00C(W)=28+00C(W)=28+00C(W)=28+00C(W)=28+00C(W)=28+00C(W)=28+00C(W)=28+00C(W)=28+00C(W)=28+00C(W)=28+00C(W)=28+00C(W)=28+00C(W)=28+00C(W)=28+00C(W)=28+00C(W)=28+00C(W)=28+00C(W)=28+00C(W)=28+00C(W)=28+00C(W)=28+00C(W)=28+00C(W)=28+00C(W)=28+00C(W)=28+00C(W)=28+00C(W)=28+00C(W)=28+00C(W)=28+00C(W)=28+00C(W)=28+00C(W)=28+00C(W)=28+00C(W)=28+00C(W)=28+00C(W)=28+00C(W)=28+00C(W)=28+00C(W)=28+00C(W)=28+00C(W)=28+00C(W)=28+00C(W)=28+00C(W)=28+00C(W)=28+00C(W)=28+00C(W)=28+00C(W)=28+00C(W)=28+00C(W)=28+00C(W)=28+00C(W)=28+00C(W)=28+00C(W)=28+00C(W)=28+00C(W)=28+00C(W)=28+00C(W)=28+00C(W)=28+00C(W)=28+00C(W)=28+00C(W)=28+00C(W)=28+00C(W)=28+00C(W)=28+00C(W)=28+00C(W)=28+00C(W)=28+00C(W)=28+00C(W)=28+00C(W)=28+00C(W)=28+00C(W)=28+00C(W)=28+00C(W)=28+00C(W)=28+00C(W)=28+00C(W)=28+00C(W)=28+00C(W)=28+00C(W)=28+00C(W)=28+00C(W)=28+00C(W)=28+00C(W)=28+00C(W)=28+00C(W)=28+00C(W)=28+00C(W)=28+00C(W)=28+00C(

1 PLAN: STORMWATER DITCH C(W) - STA. 18+00C(W)-34+50C(W)

100

SEE SHEET SW-026

CLASS II

CATEGORY - STOCKPILE EXTENT

