Figure 1. Cuyuna Country State Recreation Area, Proposed Trail Development Projects, 2019.

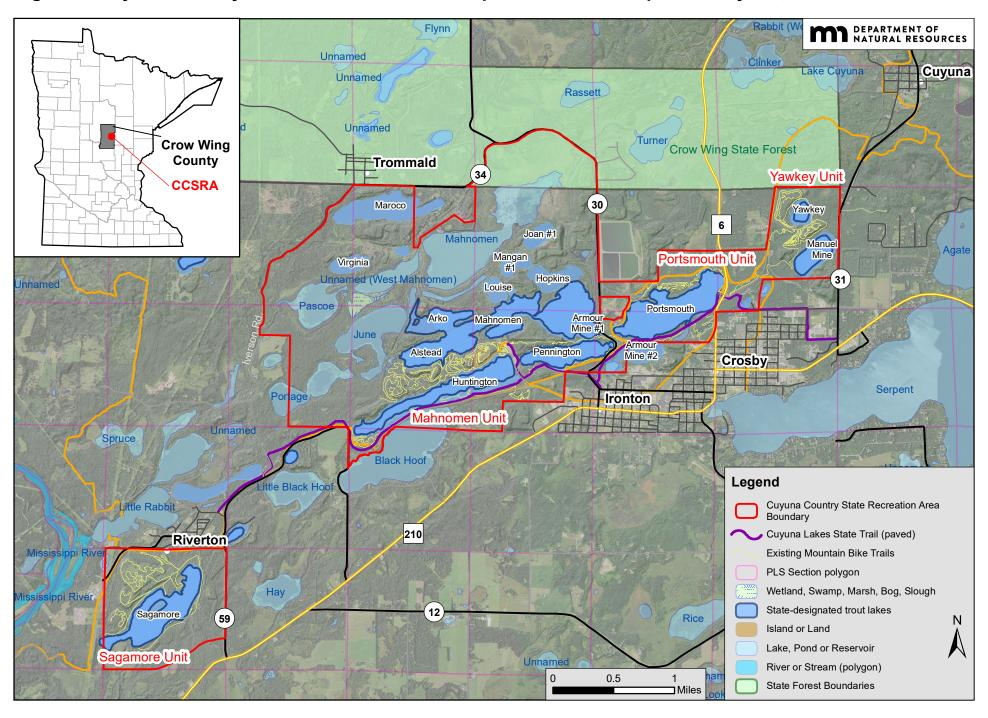
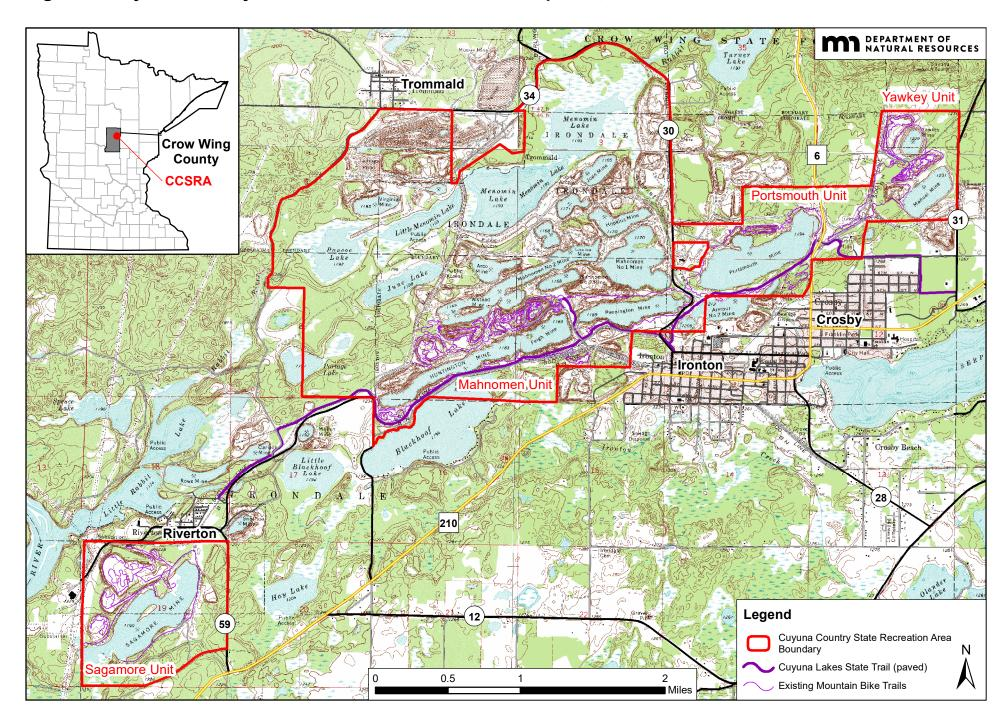
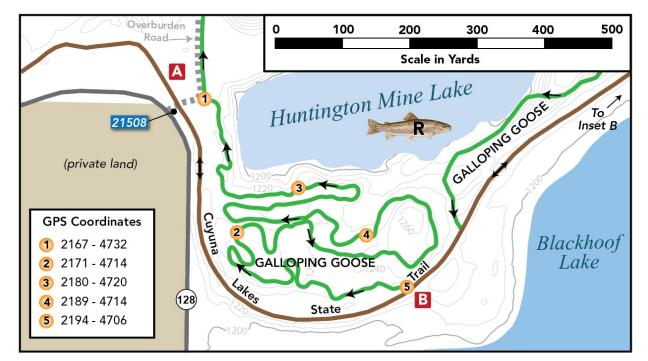
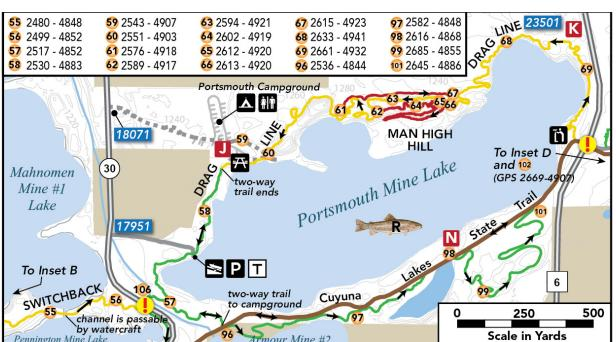
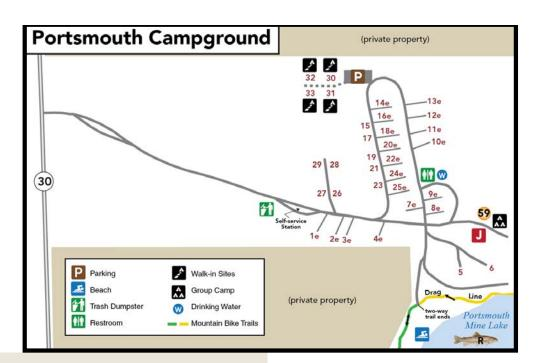


Figure 2. Cuyuna Country State Recreation Area, USGS Map 1:24,000









#### More About Cuyuna Country State Recreation Area...



Abandoned by mining companies more than 30 years ago, this area of former mining pits and rock-deposit stockpiles now boasts 5,000 acres of regenerated vegetation.

The area offers a variety of recreation opportunities including biking (both paved and mountain bike trails), snowmobiling, fishing, boating, hiking, wildlife-watching, scuba diving, camping and more.

The Cuyuna Country mountain bike trails are a 27-mile long mountain bike trail system, covering nearly 800 acres from Yawkey Mine Lake, on the east, to Huntington Mine Lake on the west. From the campground, bike east to the Croft Mine Historic Site and Yawkey Mine Lake, or go west over the channel between Mahnomen and Pennington Mine Lakes up to the Miner's Mountain Overlook and Huntington Mine Lake.

### **Cuyuna Overview** Cuyuna Trommald **Inset D** Lake (34) Maroco Mine Lake Unhighlighted areas are undeveloped, unmaintained **Inset C** and do not have public road access. Due to private land wnership, recreating in this area is not advised. Cuyuna Country. State Recreation Crosby Area $oldsymbol{\pm}$ (Mahnomen Unit) 1 Inset A Serpent Lake Ironton 110 Cuyuna Lakes State Trail (paved) Riverton P (128) Rider Rd CCSRA Inset E (Sagamore Unit) P

#### Recreation Area Winter Use:

// Areas Plowed - Miner's Mountain Rally Center, Croft Trailhead, Sagamore Trailhead, Yawkey Road and Yurt parking. Permited Uses:

no set tracks), hiking and snowmobiling (see mndnr.gov/snowmobiling for more information).


## **Winter Regulations**

- # Fat Biking tires must be at least 3.7" wide.
- // Do not ride on soft or wet trails. See park website for regulation details.

- Activities which damage the groomed trail, no restrictions on Cuyuna Lakes State Trail. State park rules still apply.
- Mo pets allowed on trails, except on Cuyuna Lakes State Trail.
- // Foot travel, except as permitted.

When rain results in wet or soft trail conditions, the trails will be immediately closed to all users until conditions improve. Please contact the park office for up-to-date information.

In addition to 27 miles of natural shoreline, six mine lakes connect to create 267 acres of continuous water surface; perfect for exploring by boat or canoe. Anglers can cast a line for trout (with a trout stamp), northern, bass, crappie or sunfish. Due to the clarity and depth of the lakes,



includes sheer walls and flat terraces, characteristic of the mine roads, railroads and other remnants of the mining industry.

recreation

and training.

ınderwater

76 2730 - 5020

83 2779 - 5004

# Packed Winter Trails (approximately 40 miles) - See park website for regulation details

2' wide - approximately 25 miles - Mahnomen Unit, Portsmouth Unit & Yawkey Unit Allowed uses - fat biking, snowshoeing and ungroomed cross country skiing

4' wide – approximately 8 miles – Sagamore Unit Allowed uses – fat biking, snowshoeing and ungroomed cross country skiing

8' wide – approximately 7 miles – Cuyuna Lakes State Trail Allowed uses – fat biking, snowshoeing, ungroomed cross country skiing and hiking Quad track

# Cuyuna Country State Recreation Area Map Includes Cuyuna Country Mountain Bike and Cuyuna Lakes State Trails MINNESOTA STATE PARKS AND TRAILS

## For more information:

Getting there: 307 3rd Street Ironton, MN 56455

Phone: 218-546-5926

**GPS** coordinates - office

(in lat/long) N 46° 28.723′

W 93° 58.597′

Phone: 651-296-6157 Toll free: 888-MINNDNR TTY: 651-296-5484

Toll free: 888-657-3929

**DNR Information Center** 

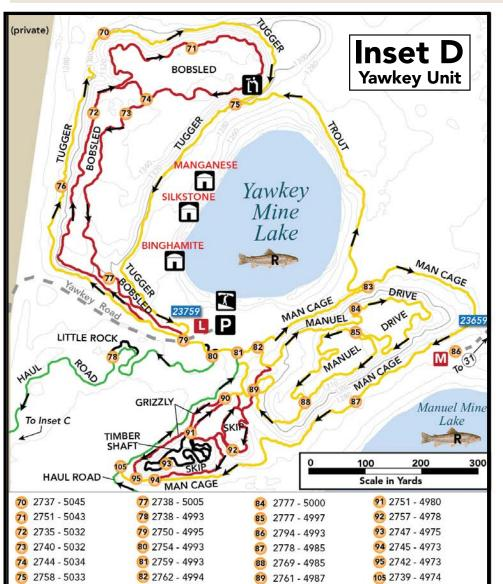
St. Paul, MN 55155-4040

500 Lafayette Road

Email: info.dnr@state.mn.us

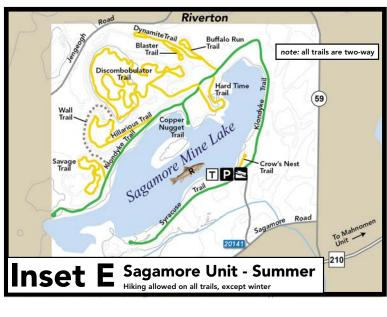
GPS coordinates - Miner's **Mountain Rally Center** (in lat/long) N 46° 29.06′ W 93° 59.563'

mndnr.gov/state\_parks/cuyuna\_country



90 2756 - 4986

**GPS Coordinates** 



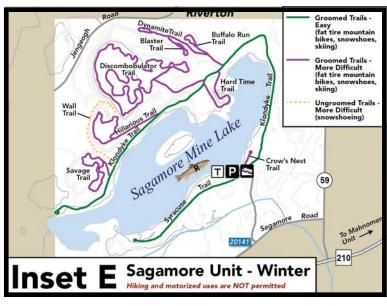


Figure 3. Cuyuna Country State Recreation Area Map (Visitor Map, Page 2 of 2)

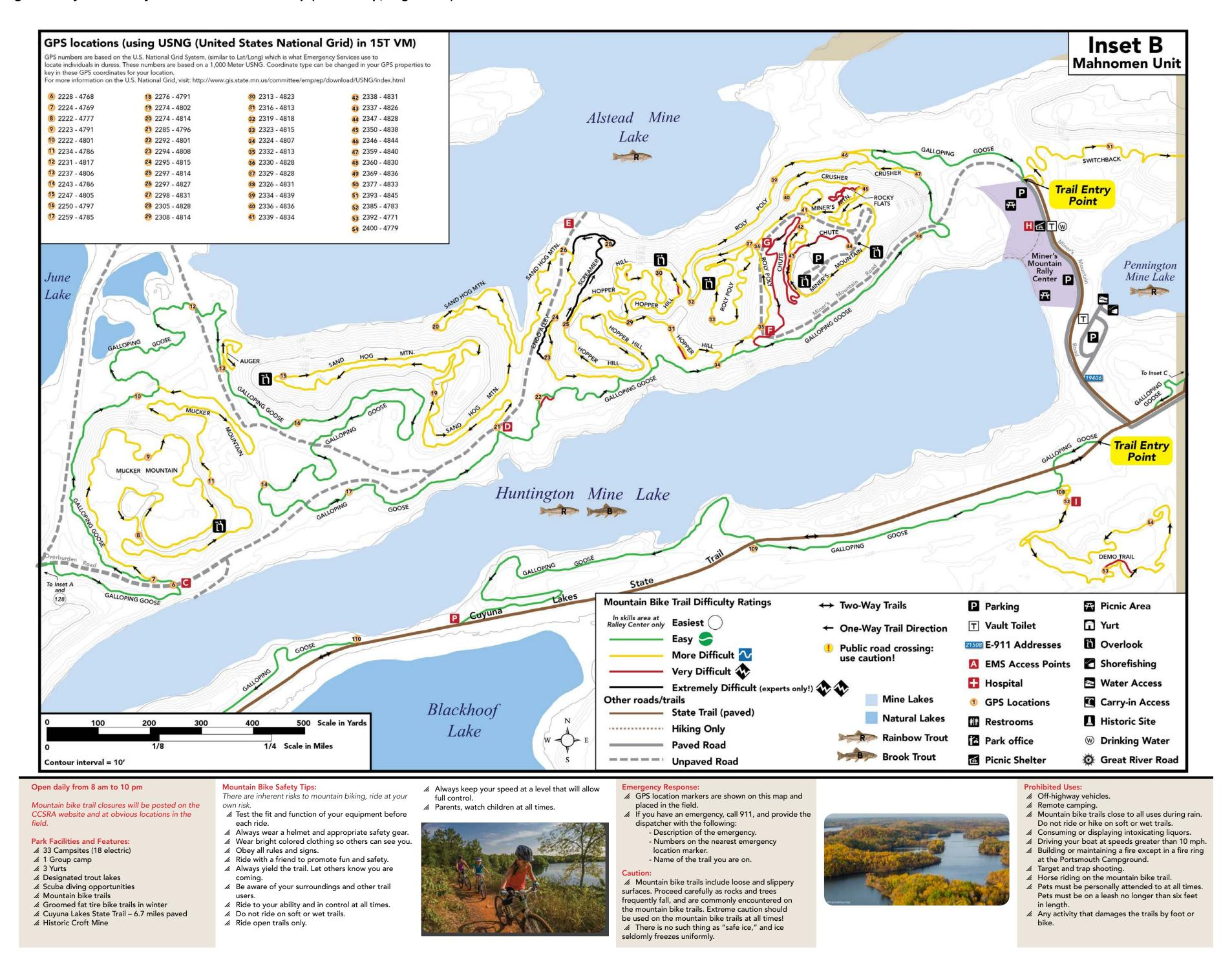


Figure 4. Cuyuna Country State Recreation Area, Mahnomen Unit Concept Plans\*

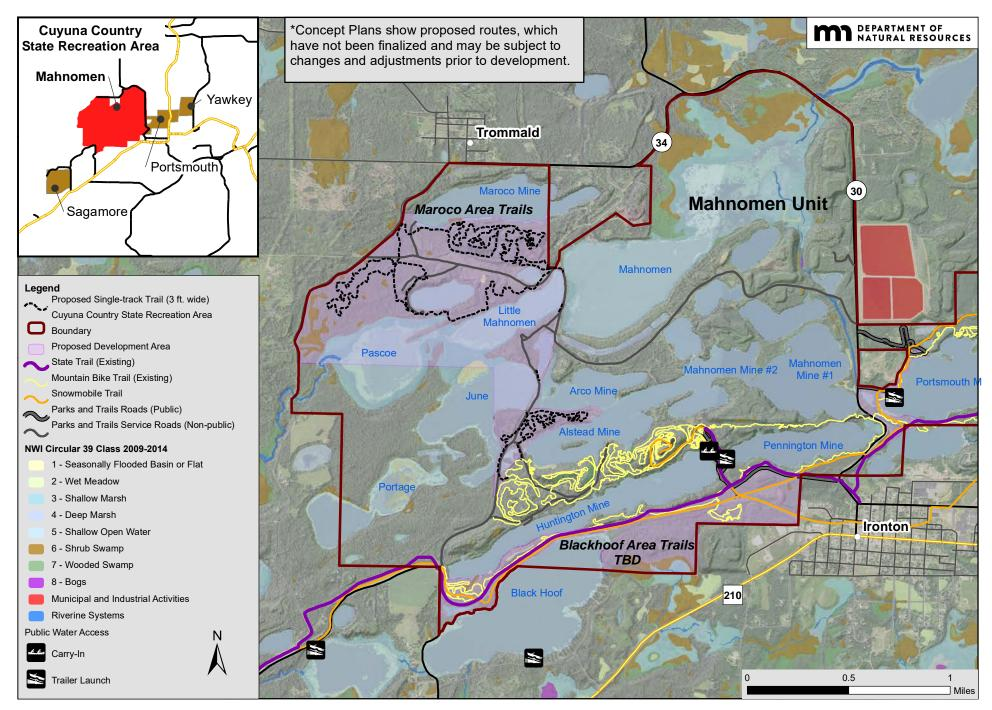


Figure 5. Cuyuna Country State Recreation Area, Sagamore Unit Concept Plans\*

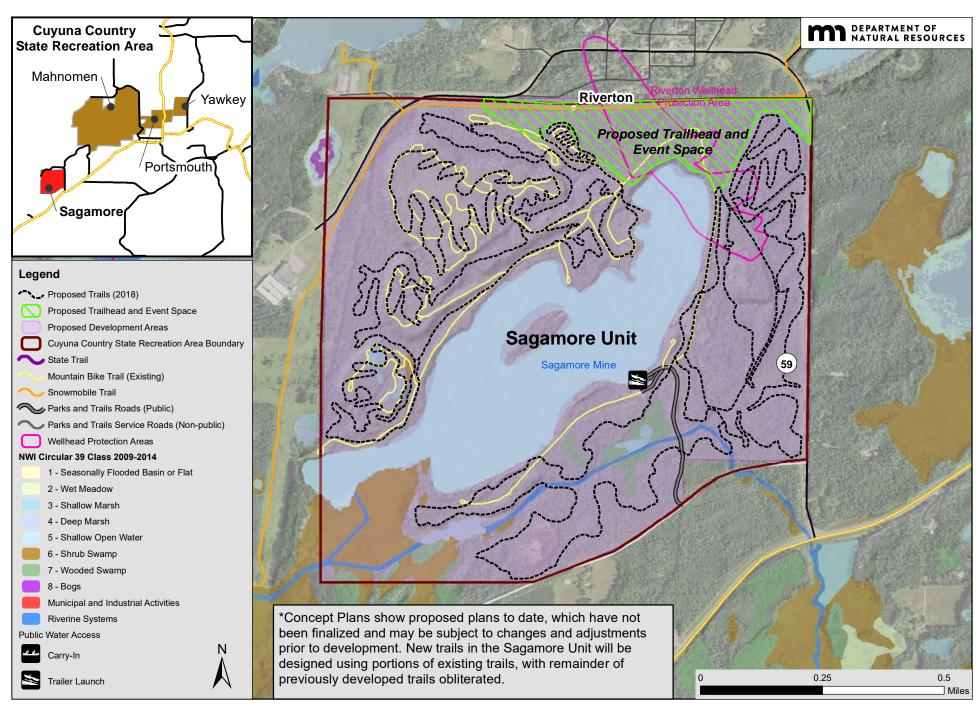


Figure 6. Cuyuna Country State Recreation Area, Portsmouth Unit Proposed Development Area.

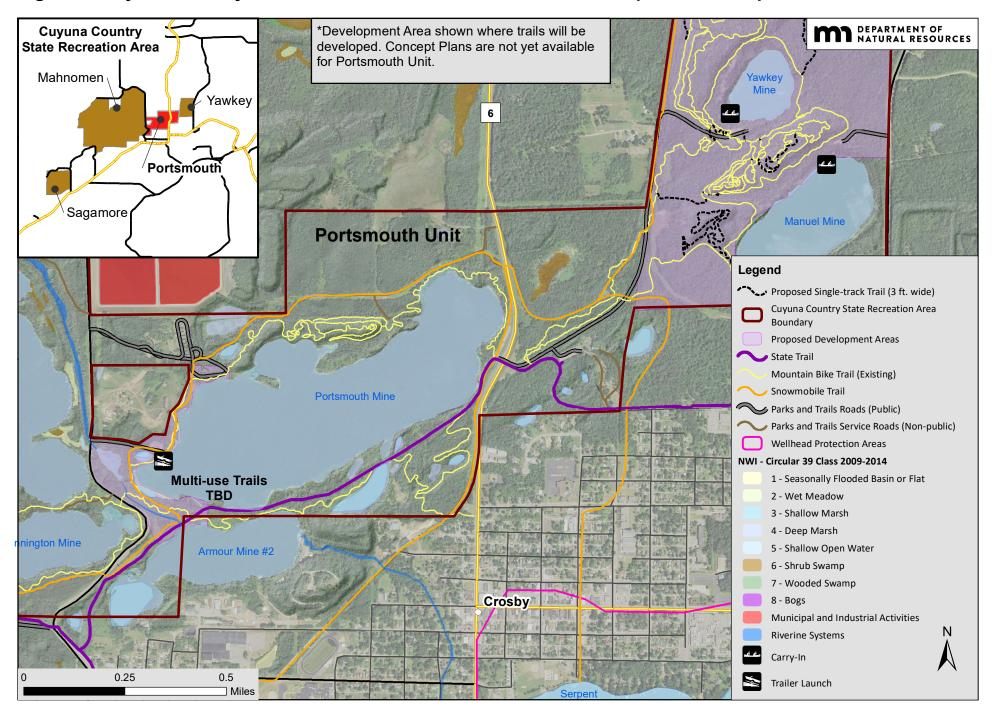


Figure 7. Cuyuna Country State Recreation Area, Yawkey Unit Concept Plans\*

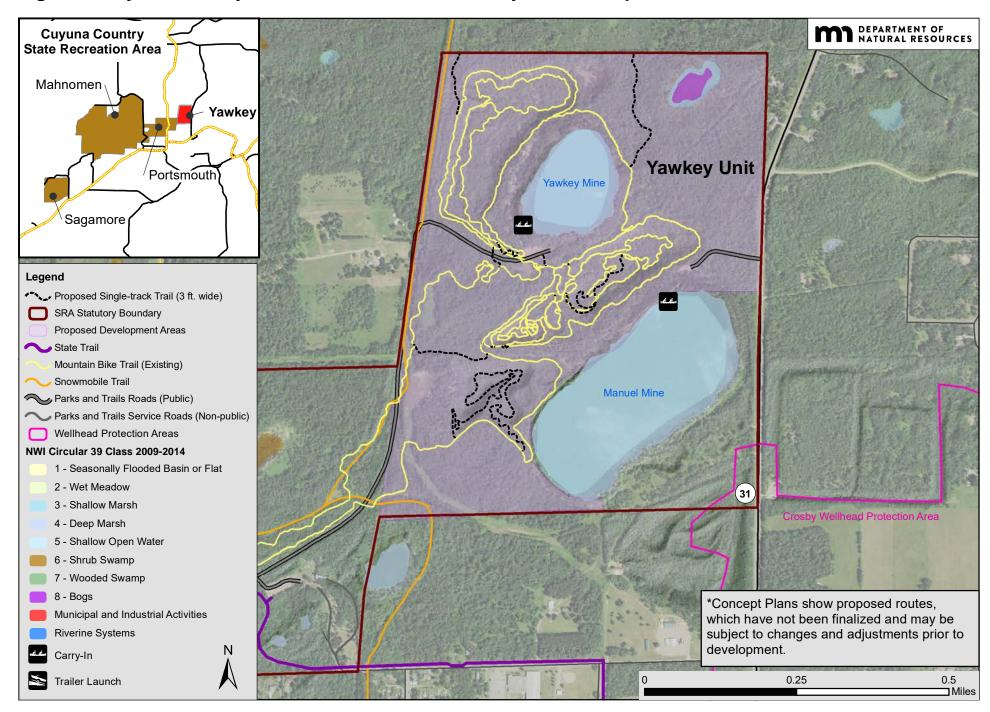


Figure 8. Cuyuna Country State Recreation Area, Native Plant Communities Land Cover

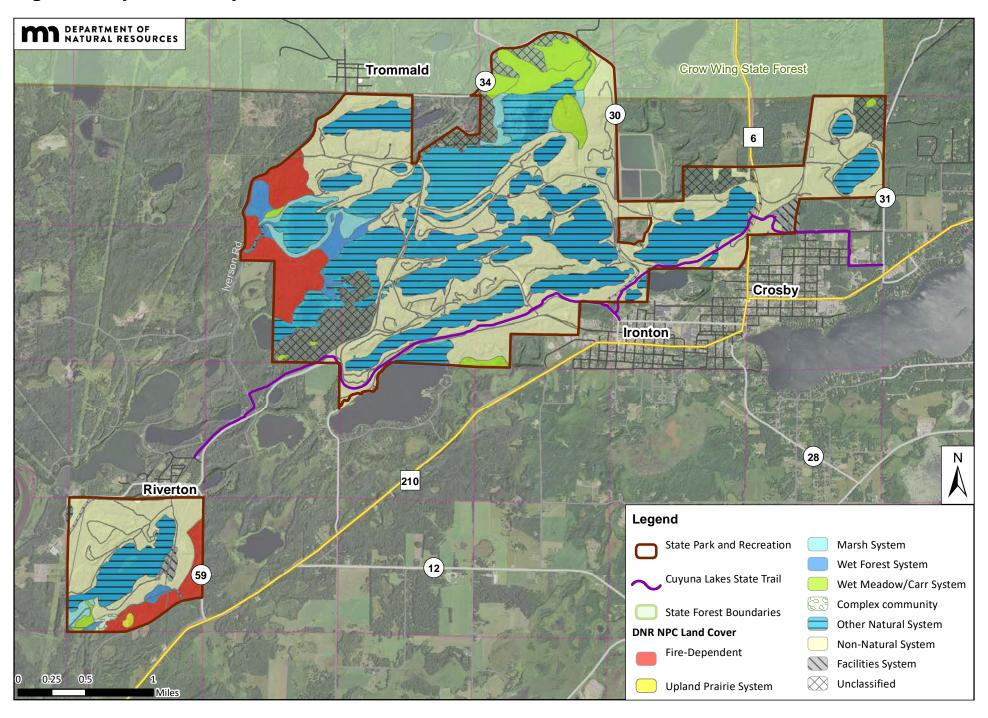


Figure 9. Cuyuna Country State Recreation Area, Mine Features

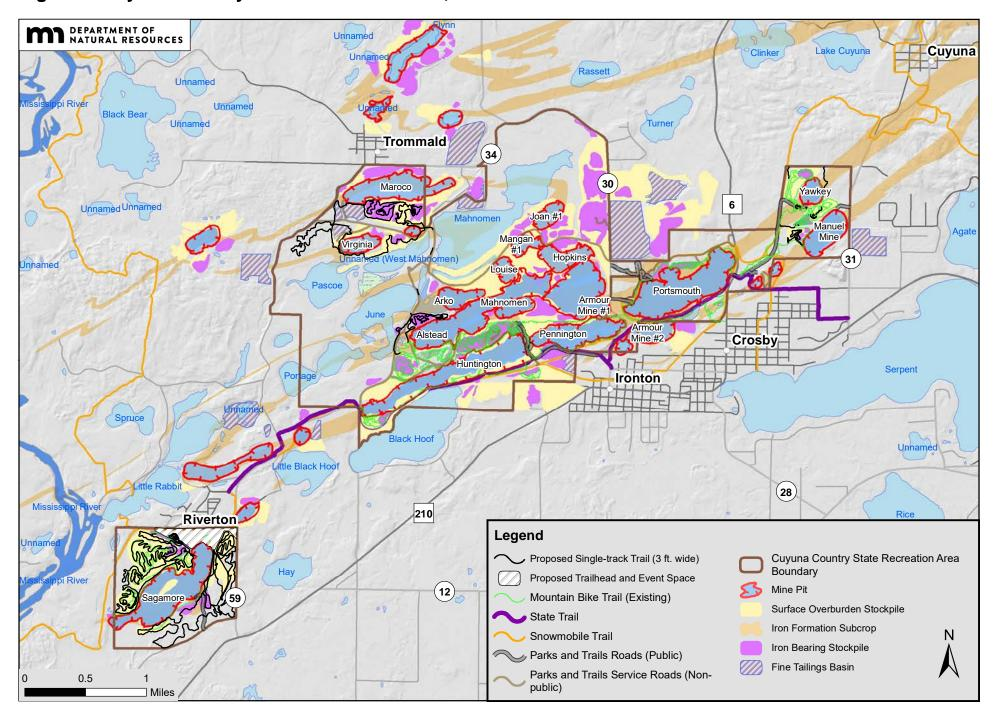


Figure 10. Cuyuna Country State Recreation Area, NRCS Soil Units

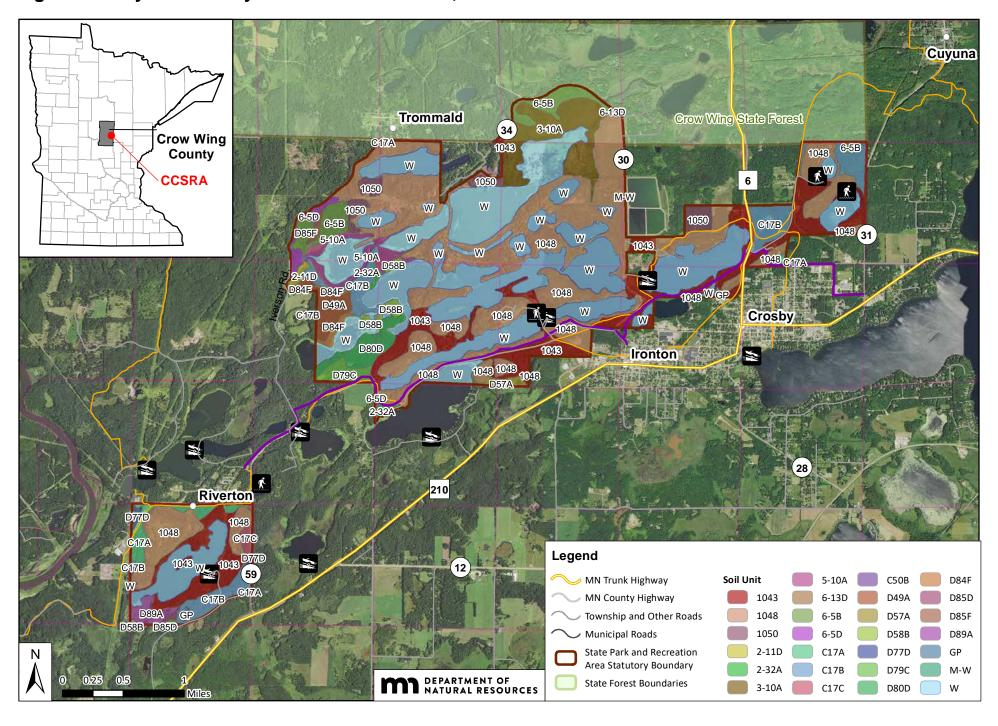


Figure 11. Natural Surface Trail Typical

(Source: MN DNR, Trail Planning, Design, and Development Guidelines. Page 6.11.)

