

Revisits to Known Topeka Shiner Localities:

further evidence of decline in Minnesota

Brett C. Nagle

Division of Ecological and Water Resources

Minnesota Department of Natural Resources

March 2014

submitted to:

Richard J. Baker

Endangered Species Coordinator

Division of Ecological Resources

Minnesota Department of Natural Resources

500 Lafayette Road

St. Paul, Minnesota 55155

TABLE OF CONTENTS

ABSTRACT		3
Introduction	N	4
METHODS		5
RESULTS		6
DISCUSSION		6
LITERATURE (CITED	10
FIGURES		11
APPENDIX A:	MAP 1: 2013 SITE REVISITS.	
APPENDIX B:	TABLE 1. DESCRIPTIONS OF 25 SITES REVISITED IN 2013, INCLUDING	
	TOPEKA SHINER PRESENCE/ABSENCE INFORMATION FROM PREVIOUS VISITS	
APPENDIX C.	VOLICHER AND HABITAT PHOTOGRAPHS	

ABSTRACT

Since 2004, the Minnesota Department of Natural Resources has monitored presence/absence of the federally endangered Topeka shiner (*Notropis topeka*) at randomly selected sites within the federally designated critical habitat. Throughout the first seven years of monitoring (2004-2010), Topeka shiners were present at an average of 76.4% of randomly selected sites, although surveyors in 2009 and 2010 noted an apparent decline in relative abundance at sites where the species was present. Monitoring surveys conducted in 2010, 2012 and 2013 found the lowest to date percentages of sites where the species was present (60%, 40%, and 30% respectively). This shift in prevalence motivated a second set of surveys in 2013 to revisit sites from recent monitoring surveys where the species was present in relatively high numbers. Results are presented for presence/absences surveys at 25 known Topeka shiner localities. Of 25 sites that were revisited in 2013, the species was present at 16 sites in low numbers relative to previous visits. Results from this and previous sampling efforts are indicative of a decline in prevalence of Topeka shiners in Minnesota. Standardization of catch effort at a set of permanent monitoring sites in addition to the annual randomized site selection within the critical habitat is recommended to further characterize Topeka shiner population dynamics in MN.

Introduction

In 2004, the Minnesota Department of Natural Resources began a program to monitor populations of Topeka shiners within the state. Based upon recommendations from the Topeka Shiner Recovery Team, a protocol was established to conduct a presence/absence survey of Topeka shiners at twenty randomly selected reaches of stream from within the federally-designated critical habitat in the Big Sioux and Rock River drainages in southwestern MN. Surveys were conducted annually from 2004 to 2010 and Topeka shiners were found at an average of 76.4% of sites over the seven year period (Ceas and Anderson 2004; Ceas and Monstad 2005, 2006; Ceas and Plain 2007; Ceas and Larson 2008, 2009, 2010). These values ranged from Topeka shiners present at 90% of the 20 randomly-selected reaches of streams in 2006, to 60% of sites in 2010. Although the annual percentage of sites where Topeka shiners were present was relatively stable for the first six years of monitoring (Figure 1), surveyors began to note a marked decline in relative abundance of the species as well as a decline in the number of segments where the species was present (Figure 2) (Ceas and Larson 2009, 2010).

Results from monitoring surveys conducted in 2012 and 2013 provided further evidence of a decline in prevalence; the percentage of segments where the species was present fell to 40% and 30% respectively, the lowest recorded values since the monitoring began in 2004 (Nagle and Larson 2013). At segments where Topeka shiners were present, they were observed in very low numbers, with the majority of segments (10 of 14) represented by five or less individuals.

In response to rapidly declining numbers in annual randomized monitoring efforts, in 2013 an additional round of surveys was initiated to determine if known localities identified in previous monitoring surveys still harbored populations of Topeka shiners. A set of known localities from recent monitoring surveys (2008, 2009, and 2010) was selected and site revisits

were conducted to determine presence/absence. Results of these surveys are detailed in this report and provide further evidence of a decline in the prevalence of Topeka shiners in Minnesota.

METHODS

Topeka shiners were collected at 43 sites within the 60 randomly selected one-mile segments visited in 2008-2010 (Ceas and Larson 2008, 2009, 2010) following the protocol first implemented by Ceas and Anderson (2004). A set of 25 of these sites was selected to revisit. Sites were selected to provide geographic coverage across the federally designated critical habitat, and sites were prioritized where the surveyor's qualitative assessment of Topeka shiner relative abundance was 'abundant' or 'common' (see Ceas and Larson 2010 for a description of relative abundance assessment). Of the 25 sites, ten were ranked as 'abundant', ten were ranked 'common', two were ranked 'present', and three were not ranked by the surveyor.

A handheld GPS unit was used to navigate to the coordinates of the capture sites from previous monitoring surveys. Photographs of capture sites presented in Ceas and Larson (2008, 2009, 2010) were employed to aid in site location. Presence/absence surveys were conducted at each site with a 15'x5'x1/8" pole seine. Due to habitat heterogeneity, sampling effort was not standardized. Sites were sampled for approximately 30 minutes before Topeka shiners would be considered absent. Surveys were conducted in July 2013 during periods of normal flow. See Map1 and Table 1 for a complete list of site locations.

RESULTS

Topeka shiners were collected at 16 of the 25 previously-known localities. See Table 1 for a complete list of sites, Topeka shiner presence/absence, number of individuals sampled, a brief description of the habitat, and information from the initial survey at each site. Topeka shiners were observed in low numbers at several of the sites where they were present; five or less individuals were collected at eight of the sixteen sites where they were present.

Plains topminnow (*Fundulus sciadicus*), is a Threatened Species in Minnesota. Although survey efforts specifically targeted Topeka shiner localities, the two species have a shared habitat preference and frequently co-occur in reaches of stream with low flow and off-channel areas (Pflieger 1997). Plains topminnows were collected at two of the 14 sites that were sampled within their range: a single individual at site 96-4 (Kanaranzi Creek), and a single individual at site 97-1 (Poplar Creek).

DISCUSSION

The randomized stream segment selection employed in annual monitoring surveys (2004-2013) may result in some portion of the segments falling on reaches of stream that do not contain suitable Topeka shiner habitat or in portions of the watershed that have not historically harbored large populations of the species, yet the species was present at an average of over 75% of these segments through 2010. Site revisits conducted in 2013 found the species present at only 64% (16/25) of localities previously known to harbor Topeka shiners in relatively high abundance. Not only were site revisits unable to demonstrate presence of the species at nine of the 25 known localities, few individuals (< 5) were captured at the majority of sites where they were present. Ceas and Larson (2008, 2009) reported hundreds of individuals at some sites where

the species was particularly abundant, while intense survey efforts at over 65 sites in 2012-2013 yielded only 176 total individuals of Topeka shiners. These results, in conjunction with those presented by Ceas and Larson (2010) and Nagle and Larson (2013) provide further evidence of a rapid decline in the prevalence of Topeka shiners in Minnesota since 2009.

The nine known Topeka shiner localities where site revisits failed to document the species' presence were located on or near the main stem of the Rock River (88-1, 113-1, 123-1), in the Pipestone Creek drainage (83-1, 84-1, 85-1), and in the Kanaranzi Creek drainage (96-4, 97-1, 98-2) (see Map 1). These latter two drainages are of particular concern, as these streams have historically harbored large populations of Topeka shiners; both systems have shown marked and dramatic declines in recent years.

Pipestone Creek

Throughout DNR monitoring efforts conducted from 2004-2010, Topeka shiners were present at 100% (n=15) of randomly selected stream segments within the Pipestone Creek drainage. In 2012 and 2013 monitoring efforts, four one-mile segments were surveyed in the Pipestone Creek watershed, and the species was documented (three individuals) at only a single site (146-6; Nagle and Larson 2013). Four sites, where Topeka shiners were considered to be common and were collected in the first seine haul in 2008-2009 monitoring surveys, were selected for revisits in 2013 (this report). Site revisits to these four localities documented the species at only a single site (104-1): two individuals were collected among hundreds of sand shiners (*Notropis stramineus*) and central stonerollers (*Campostoma anomalum*). Ceas and Larson (2007) noted increasing levels of siltation at sites in the Pipestone Creek watershed relative to previous years, which may be a factor in the observed decline in this system.

Kanaranzi Creek

Kanaranzi Creek has historically harbored a large and stable population of Topeka shiners (Dahle 2001). Throughout monitoring efforts in 2004-2010, the species was present at more than 80% (18/22) of randomly selected segments. However, a marked decrease in relative abundance is apparent in recent years, as very few individuals were collected in 2009 and 2010 (Ceas and Larson 2009, 2010). Topeka shiners were present in five of the seven segments that were surveyed in these years, but were observed in very low numbers; four of these segments were represented by a single individual. Three known localities in the Kanaranzi Creek drainage were selected for revisits in 2013, and Topeka shiners were not present at any of them.

Despite a general trend of decline across the Topeka shiner's range in Minnesota, site revisits conducted in 2013 confirmed the presence of remaining watersheds that appear to harbor large, breeding populations of the federally endangered shiner, and nine of the sites that were revisited exhibited comparable relative abundance to the initial visits. Topeka shiners were collected in spawning condition in high abundance relative to other fish species at sites in the West Branch of the Little Rock (119-1), Champepadan (95-1), and Beaver (91-1) Creek drainages. Individuals in full spawning condition were only collected at sites that had some amount of firm, course substrate available. Sites with deeply silted substrate at times yielded high numbers of individuals, but none were observed in spawning condition.

Conclusions

As the monitoring protocol was designed to be a rapid assessment of then-stable (Dahle 2001; Hatch 2001) MN populations, presence/absence surveys were conducted with no standardization of catch effort or enumeration of individuals collected. Given that results of

recent monitoring efforts have demonstrated a loss of stability in these populations, it is recommended that further steps be taken to provide more quantitative documentation of Topeka shiner distribution and abundance. A standardized catch effort conducted annually at a set of permanent monitoring sites would provide a more detailed characterization of Topeka shiner population dynamics in Minnesota. Further, annual characterization of habitats at these stations could potentially correlate specific habitat alterations with Topeka shiner prevalence.

LITERATURE CITED

- Ceas, P. A., and Y. C. Anderson. 2004. Results of a pilot monitoring project for Topeka shiners in southwestern Minnesota. Minnesota Department of Natural Resources Report.
- Ceas, P. A., and Y. A. Monstad. 2005. Results of a pilot monitoring project for Topeka shiners in southwestern Minnesota: Year two. Minnesota Department of Natural Resources Report.
- Ceas, P. A., and Y. A. Monstad. 2006. Topeka shiner monitoring in Minnesota: Year three.

 Minnesota Department of Natural Resources Report.
- Ceas, P. A., and A. M. Plain. 2007. Topeka shiner monitoring in Minnesota: Year four.

 Minnesota Department of Natural Resources Report.
- Ceas, P. A., and K. A. Larson. 2008. Topeka shiner monitoring in Minnesota: Year five.

 Minnesota Department of Natural Resources Report.
- Ceas, P. A., and K. A. Larson. 2009. Topeka shiner monitoring in Minnesota: Year six.

 Minnesota Department of Natural Resources Report.
- Dahle, S. P. 2001. Studies of Topeka shiner (*Notropis Topeka*) life history and distribution in Minnesota. M.S. Thesis, University of Minnesota, St. Paul.
- Hatch, J. T. 2001. What we know about Minnesota's first endangered fish species: the Topeka shiner. Journal of the Minnesota Academy of Science. 65:39-46.61: 210-217.
- Nagle, B.C. and K.A. Larson. 2013. Topeka shiner monitoring in Minnesota: 2012-2013.
 Minnesota Department of Natural Resources Report.
- Pflieger, W. L. 1997. The fishes of Missouri. Missouri Department of Conservation.

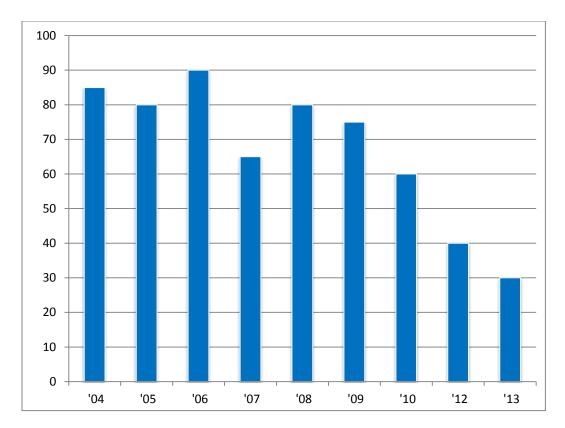


Figure 1: Percentage of randomly selected stream segments where Topeka shiners were captured, 2004-2013.

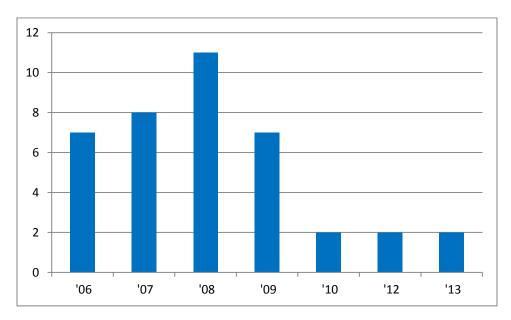


Figure 2: Number of sites where Topeka shiners were considered 'common' or 'abundant': 2006-2013.

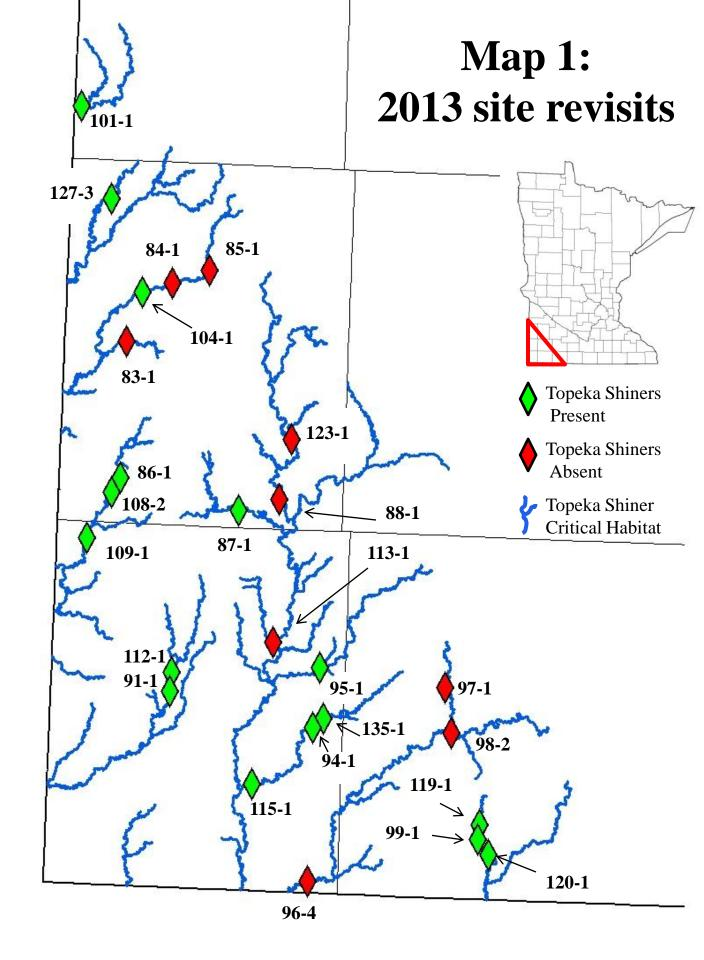


Table 1. Locations of the 25 sites that were revisited in 2013: a brief habitat description for each site, information from prior visits during monitoring surveys, Lat/Long coordinates, and a "Common Location" descriptor (approximate mileage & direction to nearest town/highways). Habitat type is an aproximate characterization of the specific sample site: pooled areas along the stream channel ('pool'); low-flow reaches of stream and backwater habitats along the main channel boundary ('in-channel/MCB'); ponds adjacent to the sample reach that are not connected to the main channel of the stream ('pool, off-channel').

Site	Stream Name		County	Township Name	Habitat Type	Latitude	Longitude					
83-1	South Branch Pipestone Creek											
	3 mi S Cazevovia		Pipestone	Troy	in-channel/MCB	44.02348300	-96.36816800					
	2013 Visit:	No Topeka shi	ners captured.									
	Habitat Description:	Slowly flowing	Slowly flowing, 3m wide stream. Some submerged macrophytes, reed canary grass on banks.									
	Substrate:											
	Prior Visits Topeka shiners were common at this site in 2004, 2007, and 2008 surveys; they were sampled in the first											
	F FIOF VISITS	seine haul in all three visits. Surveyors noted an increase in siltation between 2004 and 2007 surveys.										
	rior visits	•			•							
	riior visits	•			•							
Site	Stream Name	•			•							
Site 84-1		seine haul in al	l three visits. S	Surveyors noted an inc	rease in siltation bety	ween 2004 and 2007 s	surveys.					
	Stream Name	seine haul in al	l three visits. S	Surveyors noted an inc	rease in siltation bety	ween 2004 and 2007 s	surveys.					
	Stream Name North Branch Pipe	seine haul in al	l three visits. S County Pipestone	Surveyors noted an inc	rease in siltation betw	veen 2004 and 2007 s Latitude	surveys. Longitude					
	Stream Name North Branch Pipe at US Hwy 75, 5.5 mi N	estone Creek N of Pipestone No Topeka shi	County Pipestone ners captured.	Surveyors noted an inc	rease in siltation between the siltation bet	Latitude 44.08139100	surveys. Longitude					
	Stream Name North Branch Pipe at US Hwy 75, 5.5 mi N 2013 Visit:	estone Creek N of Pipestone No Topeka shi Slowly flowing	County Pipestone ners captured. g, 3-5m wide s	Township Name Troy	rease in siltation between the siltation bet	Latitude 44.08139100 n of bridge.	surveys. Longitude					
	Stream Name North Branch Pipe at US Hwy 75, 5.5 mi N 2013 Visit:	estone Creek N of Pipestone No Topeka shi Slowly flowing	County Pipestone ners captured. g, 3-5m wide stand submerg	Township Name Troy tream. Stream is deep	rease in siltation between the siltation bet	Latitude 44.08139100 n of bridge.	surveys. Longitude					

Table 1 Continued

Site	Stream Name	County	Township Name	Habitat Type	Latitude	Longitude					
85-1	North Branch Pipes	tone Creek									
	3 mi W of Holland	Pipestone	Grange	pool	44.09503200	-96.25733500					
	2013 Visit:	No Topeka shiners captured.									
	Habitat Description:	Pooled area downstream of Cl	Pooled area downstream of CR 8 bridge. Black bullhead very abundant, very few minnows.								
	Substrate:	Gravel, cobble, silt									
	Prior Visits	Topeka shiners were common	and were captured o	n the first seine haul i	in 2004 and 2008.						
Site	Stream Name	County	Township Name	Habitat Type	Latitude	Longitude					
86-1	Send of S.R.C. State Part at Co Hwy 20	k Pipestone	Eden	pool, off-channel	43.8919	-96.3682					
	2013 Visit:	3 Topeka shiners captured in a	approx 30 minutes of	seining							
	Habitat Description:	Stream is a series of interconn	ected pools. Sampled	l in off channel pool,	~15 m from stream.						
		Orangespotted sunfish extrem	ely abundant in pool	(>200 per seine haul)).						
	Substrate:	Boulder, silt, gravel									
	2008 Visit:	Topeka shiners captured in fir	st seine haul and wer	e considered to be							
		"extremely abundant (probab									

Table 1 Continued

Site	Stream Name	County	Township Name	Habitat Type	Latitude	Longitude				
87-1	Poplar Creek									
	4 mi WSW of Edgerton	Pipestone	Elmer	in-channel/MCB	43.86598500	-96.20459300				
	2013 Visit:	A single Topeka shiner captur	A single Topeka shiner captured in approx 30 minutes of seining							
	Habitat Description:	A sandy backwater along the	main channel of the st	ream. Stream is a sm	all (2-3m wide) mean	dering headwater.				
	Substrate:	Sand, gravel, silt								
	2008 Visit:	Topeka Shiners were common and were captured on the first seine haul								
Site	Stream Name	County	Township Name	Habitat Type	Latitude	Longitude				
88-1	Rock River									
	0.5 mi W of Edgerton	Pipestone	Osborne	in-channel/MCB	43.87779200	-96.14987700				
	2013 Visit:	No Topeka shiners captured.								
	Habitat Description:	8m wide, sluggish stream. No	perceptible flow. Sar	npled in a deeply silt	ed oxbow.					
	Substrate:	deep (1m) silt over sand								
	2008 Visit:	Topeka Shiners were commor	n and were captured o	n the first seine haul						
Site	Stream Name	County	Township Name	Habitat Type	Latitude	Longitude				
91-1	Beaver Creek at Co F	Rd 8 Rock	Mound	pool	43.688601	-96.28943400				
	2013 Visit:	11 Topeka shiners captured in	the first two seine ha	uls. Males were tube	rculate and in spawni	ng condition.				
	Habitat Description:									
	Substrate:	Gravel, silt, large cobble	•							
	2008 Visit:	Topeka Shiners were abundan	at and were captured of	on the first seine haul						

Table 1 Continued

Site

Stream Name

Elk Creek at Co Hwy 3, 1 mi W of M 2013 Visit:		Rock	Luverne	in-channel/MCB	43.65984300	-96.09298500			
	2.7711								
	<u> 3 Topeka shiners</u>	s captured in							
Habitat Description:	3m wide stream	with no perce	eptible flow. Deeply si	ilted and mucky subst	rate.				
Substrate:	Deep silt and muck (0.5m) over sand								
2008 Visit:	Topeka Shiners	were abundar	nt and were captured of	on the first seine haul					
Stream Name		County	Township Name	Habitat Type	Latitude	Longitude			
Trib to Champepad	an Creek								
at Co Rd 8, 2.5 mi S of Ke	enneth	Rock	Vienna	pool	43.71754700	-96.08623300			
2013 Visit: 12 Topeka shiners captured on first seine haul. Males were tuberculate and in spawning condition.									
Habitat Description: 15 m wide pool at culvert at Co Rd 8.									
Substrate:	Gravel, silt								
2008 Visit:	Topeka shiners v	vere very abu	ındant and were captu	red on the first seine	haul.				
Stream Name		County	Township Name	Habitat Type	Latitude	Longitude			
Kanaranzi Creek									
4.5 mi SSW of Kanaranzi		Rock	Kanaranzi	in-channel/MCB	43.51205300	-96.09340700			
2013 Visit:	No Topeka shine	ers captured.							
Habitat Description:	Ample sandbars	and backwate	er habitat along MCB						
Substrate:	Gravel, sand, silt	t (deep in off-	-channel areas)						
	Trib to Champepada at Co Rd 8, 2.5 mi S of Ko 2013 Visit: Habitat Description: Substrate: 2008 Visit: Stream Name Kanaranzi Creek 4.5 mi SSW of Kanaranzi 2013 Visit:	2008 Visit: Topeka Shiners visits Stream Name Trib to Champepadan Creek at Co Rd 8, 2.5 mi S of Kenneth 2013 Visit: 12 Topeka shiner Habitat Description: 15 m wide pool at Gravel, silt 2008 Visit: Topeka shiners visits Stream Name Kanaranzi Creek 4.5 mi SSW of Kanaranzi 2013 Visit: No Topeka shiner	2008 Visit: Topeka Shiners were abundar Stream Name County Trib to Champepadan Creek at Co Rd 8, 2.5 mi S of Kenneth Rock 2013 Visit: 12 Topeka shiners captured of the substrate: Gravel, silt 2008 Visit: Topeka shiners were very abuse Stream Name County Kanaranzi Creek 4.5 mi SSW of Kanaranzi Rock 2013 Visit: No Topeka shiners captured.	2008 Visit: Topeka Shiners were abundant and were captured of Stream Name County Township Name Trib to Champepadan Creek at Co Rd 8, 2.5 mi S of Kenneth Rock Vienna 2013 Visit: 12 Topeka shiners captured on first seine haul. Male Habitat Description: 15 m wide pool at culvert at Co Rd 8. Substrate: Gravel, silt 2008 Visit: Topeka shiners were very abundant and were captured Stream Name County Township Name Kanaranzi Creek 4.5 mi SSW of Kanaranzi Rock Kanaranzi No Topeka shiners captured.	2008 Visit: Topeka Shiners were abundant and were captured on the first seine haul Stream Name County Township Name Habitat Type Trib to Champepadan Creek at Co Rd 8, 2.5 mi S of Kenneth Rock Vienna pool 2013 Visit: 12 Topeka shiners captured on first seine haul. Males were tuberculate at Habitat Description: 15 m wide pool at culvert at Co Rd 8. Substrate: Gravel, silt Topeka shiners were very abundant and were captured on the first seine lateral to the first seine late	2008 Visit: Topeka Shiners were abundant and were captured on the first seine haul Stream Name County Township Name Habitat Type Latitude Trib to Champepadan Creek at Co Rd 8, 2.5 mi S of Kenneth Rock Vienna pool 43.71754700 2013 Visit: 12 Topeka shiners captured on first seine haul. Males were tuberculate and in spawning cond. Habitat Description: 15 m wide pool at culvert at Co Rd 8. Substrate: Gravel, silt County Township Name Habitat Type Latitude Kanaranzi Creek 4.5 mi SSW of Kanaranzi Rock Kanaranzi in-channel/MCB 43.51205300			

Township Name

Habitat Type

Latitude

Longitude

County

Table 1 Continued

Site	Stream Name		County	Township Name	Habitat Type	Latitude	Longitude						
97-1	Kanaranzi Creek												
	at Co Rd 14, 5 mi N of A	drian	Nobles	Larkin	in-channel/MCB	43.70290400	-95.91414						
	2013 Visit:	No Topeka shine	ers captured.										
	Habitat Description:	Sandy pools and	backwaters d	lownstream of Co Rd	14 bridge								
	Substrate:	Sand, silt, muck	and, silt, muck										
	2008 Visit:	Topeka Shiners	were commor	and were captured of	on the first seine haul								
Site	Stream Name		County	Township Name	Habitat Type	Latitude	Longitude						
Ditt	Ber cam r tame					East Branch Kanaranzi Creek							
98-2		anzi Creek		•									
			Nobles	Olney	pool, off-channel	43.65927900	-95.90449700						
	East Branch Kanai	f Adrian	Nobles	_	pool, off-channel	43.65927900	-95.90449700						
	East Branch Kanar at Dolan Ave, 2 mi NE o	f Adrian No Topeka shine	Nobles ers captured.	Olney	pool, off-channel bank. Thick submerge		-95.90449700						
	East Branch Kanar at Dolan Ave, 2 mi NE of 2013 Visit:	f Adrian No Topeka shine Site is a small, so	Nobles ers captured. oft-bottomed	Olney pool, 2m from the S I		d macrophytes and	-95.90449700						
	East Branch Kanar at Dolan Ave, 2 mi NE of 2013 Visit:	f Adrian No Topeka shine Site is a small, so	Nobles ers captured. oft-bottomed	Olney pool, 2m from the S I	bank. Thick submerge	d macrophytes and	-95.90449700						

Table 1 Continued

Site	Stream Name	County	Township Name	Habitat Type	Latitude	Longitude					
99-1	West Branch Little Rock Creek										
	4 mi WNW of Ransom	Nobles	Little Rock	pool	43.55766100	-95.86343100					
	2013 Visit:	4 Topeka shiners captured in	n first seine haul								
	Habitat Description:	50m long pool downstream	Im long pool downstream of bridge. No perceptible flow. Abundant filamentous algae.								
		Stream is 2-3m wide downst	ream of pool. Johnny d	arters very abundant	•						
	Substrate:	0.5m silt over gravel and col	bble								
	2008 Visit: Topeka shiners were collected on the first seine.										
Site	Stream Name	County	Township Name	Habitat Type	Latitude	Longitude					
101-1	Medary Creek										
	7.5 mi W of Lake Benton	Lincoln	Verdi	pool	44.24785000	-96.44218000					
	2013 Visit:	8 Topeka shiners captured: 2 in the first seine haul, 6 captured in second.									
	Habitat Description:	Extensive pool habitat upstr	eam of bridge. Water w	as deep enough to h	amper seining. Deep s	silt (0.5m) in					
	-	off-channel areas.	-		- •						
	Substrate:	Cobble, gravel, muck									
	2009 Visit:	Topeka shiners were capture	ed on the first seine hau	l and were "extreme	ly abundant".						

Table 1 Continued

Site	Stream Name		County	Township Name	Habitat Type	Latitude	Longitude				
104-1	North Branch Pipestone Creek										
	at Co Rd 76, 1.5 mi NE	Cazenovia	Pipestone	Troy	pool	44.07115000	-96.34819600				
	2013 Visit:	-	-	single individual amon	-		uul,				
	and the second individual was collected among hundreds of other minnows (mostly <i>Campostoma</i> and <i>N. stramineus</i>) in the fourth seine haul.										
	Habitat Description:	Long, shallow	pool (7-10m w	ride) downstream of br		all riffle. Little/no flo	w.				
	Substrate:	Firm. Gravel, sand, silt									
	2009 Visit:	Topeka shiner	Topeka shiners were common and were collected on the first seine haul.								
Site	Stream Name		County	Township Name	Habitat Type	Latitude	Longitude				
108-2	Split Rock Creek										
	at Co Rd 51, 2 mi NE o	f Jasper	Pipestone	Eden	pool	43.878304	-96.379794				
	2013 Visit:	2013 Visit: 6 Topeka shiners captured in the first seine haul, despite boulders and large cobble.									
	Habitat Description: Small, bouldered pool, connected to pooled area at bridge.										
	Substrate: Gravel, cobble, boulders										
	2009 Visit: Topeka shiners were collected in the first seine haul of the second site.										

Table 1 Continued

Site	Stream Name	County	Township Name	Habitat Type	Latitude	Longitude				
109-1	Split Rock Creek 1 mi SW Jasper	Rock	Rose Dell	pool	43.83360600	-96.41170100				
	2013 Visit: Habitat Description: Substrate:	5 Topeka shiners captured in third seine haul. Males were in spawning condition. Side pool at bend in stream. No flow. Some sparse vegetation. Gravel, sand, silt								
	2009 Visit:	Topeka shiners were common and were captured on the first seine haul.								
Site	Stream Name	County	Township Name	Habitat Type	Latitude	Longitude				
112-1	Beaver Creek 5 mi NW of Luverne	Rock	Mound	pool	43.70715200	-96.28818400				
	2013 Visit:	substrate made seining difficult.								
	Habitat Description:									
	Substrate:	Bedrock, silt	-							

Table 1 Continued

Site	Stream Name	Co	ounty	Township Name	Habitat Type	Latitude	Longitude			
113-1	Trib to Rock River									
	3 mi SE of Hardwick	R	Rock	Vienna	pool	43.73970500	-96.15153000			
	2013 Visit: No Topeka shiners captured in approx 30 min of seining.									
	Habitat Description:	Shallow sandy pool a	along stre	eam margin. Easy to sa	imple; lots of fish, no	o Topeka shiners.				
	Substrate:	Sand, gravel, silt	Sand, gravel, silt							
	2009 Visit:	Topeka shiners were	Copeka shiners were abundant and collected on the first seine haul.							
Site	Stream Name	Co	ounty	Township Name	Habitat Type	Latitude	Longitude			
115-1	Elk Creek									
	4 mi NW of Kanaranzi	R	Rock	Magnolia	pool	43.60262600	-96.17345800			
	2013 Visit:	3 Topeka shiners cap	otured in	approx 30 min of sein	ing.					
	Habitat Description:	Pooled area at bend i	n stream	, downstream of bridge	e. Lots of cattle eros	ion and deep muck				
	Substrate:	Sand, gravel, silt								
	2009 Visit:	Topeka shiners were	common	and were collected or	n the first seine haul.					
Site	Stream Name	Co	ounty	Township Name	Habitat Type	Latitude	Longitude			
119-1	West Branch Little	Rock Creek								
	at Co Rd 56, 4 mi NW Ra	ansom No	obles	Little Rock	pool	43.57232000	-95.86098400			
	2013 Visit:	3 Visit: 17 Topeka shiners captured in first two seine hauls. Numerous males in spawning condition.								
	Habitat Description:	Shallow, 3-4m wide s	stream w	rith no perceptible flow	v. Firm gravel substr	ate.				
	Substrate:	Gravel, sand, silt								
	2009 Visit:	Topeka shiners were	captured	on the first seine haul	l.					

Table 1 Continued

Site	Stream Name		County	Township Name	Habitat Type	Latitude	Longitude
120-1	West Branch Little	er Rock Creek					
	2.5 mi W of Ransom		Nobles	Little Rock	pool	43.54323400	-95.84751500
	2013 Visit:	7 Topeka shiners	captured in	first two seine hauls.			
	Habitat Description:	Deeply silted poor	led area dow	nstream of bridge.			
	Substrate:	Deep silt (0.5m) o	over gravel				
	2009 Visit:	Topeka shiners w	ere common	and were collected o	n the first seine haul.		
Site	Stream Name		County	Township Name	Habitat Type	Latitude	Longitude
123-1	Rock River 4 mi N o	f Edgerton I	Pipestone	Osborne	in-channel/MCB	43.93561	-96.1364
	2013 Visit:	No Topeka shiner	rs captured.				
	Habitat Description:	Very slowly flowi		e reach of stream			
	Substrate:	Gravel, sand, silt	8,				
		, ,					
	2010 Visit:	A single Topeka s	shiner was co	ollected.			
C!4.	Chucama Nama		County	Township Nome	Habitat Toma	T offer Jo	Longitudo
Site	Stream Name		·	Township Name	Habitat Type	Latitude	Longitude
127-3	Willow Creek		Pipestone	Osborne	in-channel/MCB	43.93561	-96.1364
	2.5 mi E South Dakota s	state line; 2.5 mi S Li	incoln Co. li	ne			
	2013 Visit:	3 Topeka shiners	s captured i	n the first seine haul	among >1000 <i>Hybo</i>	gnathus hankinsoni	
	Habitat Description:	a 30m x 20m stoc	k pond with	sparse submerged ma	acrophytes		
	Substrate:	muck, silt, sand					
	2010 Visit:	Topeka shiners w	ere abundan	t.			

Table 1 Concluded

Site	Stream Name	County	Township Name	Habitat Type	Latitude	Longitude			
135-1	Elk Creek 1.5 mi N of Magnolia	Rock	Magnolia	pool/off-channel	43.602626	-96.173458			
2013 Visit: 1 Topeka shiner collected in approx 30 min of seining. <i>Pimephales promelas</i> was very abundant in The landowner stated that this pond was completely dry in late summer 2012. We briefly sampled in another pool that was connected to Elk Creek that was >3m deep and difficulty 2 individuals were collected in a single seine-dip on the margin of the pool.									
	Habitat Description: Substrate:	Approximately 20m x 30m c Sand, muck	oproximately 20m x 30m off-channel pond, with soft substrate and sparse submerged vegetatind, muck						
	2010 Visit:	Topeka shiners were abunda	nt and were captured o	on the first seine haul.					

Appendix C- Habitat and Voucher Photographs

Habitat photographs are presented for all sites revisited in additional monitoring surveys in 2013. Photographs represent the specific site where they were collected in previous years of monitoring. Original site number designations are retained from 2008, 2009, and 2010 monitoring surveys. Voucher photographs are presented for each of the sites where Topeka shiners were collected.

Site 83-1, Pipestone Creek: no Topeka shiners captured.



Site 84-1, N. Br. Pipestone Creek: no Topeka shiners captured.



Site 85-1, N. Br. Pipestone Creek: no Topeka shiners captured.



Site 86-1, N. Br. Pipestone Creek: habitat and voucher photos.





Site 87-1, Poplar Creek: habitat and voucher photos.





Site 88-1, Rock River: no Topeka shiners captured.



Site 91-1, Beaver Creek: habitat photo.



Site 91-1, Beaver Creek: voucher photo.



Site 94-1, Elk Creek: habitat photo.



Site 94-1, Elk Creek: voucher photo.



Site 95-1, Trib to Champepadan Creek: habitat photo.



Site 95-1, Trib to Champepadan Creek: voucher photo.



Site 96-4, Kanaranzi Creek: no Topeka shiners captured.



Site 97-1, Kanaranzi Creek: no Topeka shiners captured.



Site 98-2, E. Br. Kanaranzi Creek: no Topeka shiners captured.



Site 99-1, Little Rock Creek: habitat photo.



Site 99-1, Little Rock Creek: voucher photo.



Site 101-1, Medary Creek: habitat photo.



Site 101-1, Medary Creek: voucher photo.



Site 104-1, N. Br. Pipestone Creek: habitat photo.



Site 104-1, N. Br. Pipestone Creek: voucher photo.



Site 108-2, Split Rock Creek: habitat photo.



Site 108-2, Split Rock Creek: voucher photo.



Site 109-1, Split Rock Creek: voucher photo (no habitat photo).



Site 112-1, Beaver Creek: habitat photo.



Site 112-1, Beaver Creek: voucher photo.



Site 113-1, Rock River: no Topeka shiners captured.



Site 115-1, Elk Creek: habitat photo.



Site 115-1, Elk Creek: voucher photo.



Site 119-1, Little Rock Creek: habitat photo.



Site 119-1, Little Rock Creek: voucher photo.



Site 120-1, Little Rock Creek: habitat photo.



Site 120-1, Little Rock Creek: habitat photo.



Site 123-1, Rock River: no Topeka shiners captured.



Site 127-3, Willow Creek: habitat photo.



Site 127-3, Willow Creek: voucher photo.



Site 135-1, Elk Creek: habitat photo.



Site 135-1, Elk Creek: voucher photo.

