

Figure 1. Current land use at Felton Prairie.

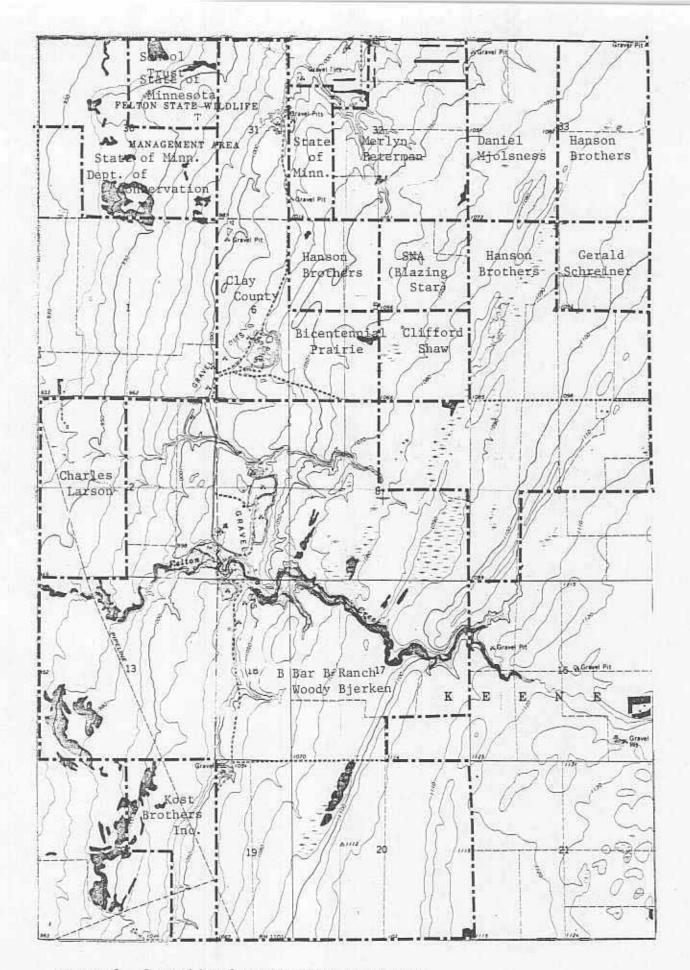
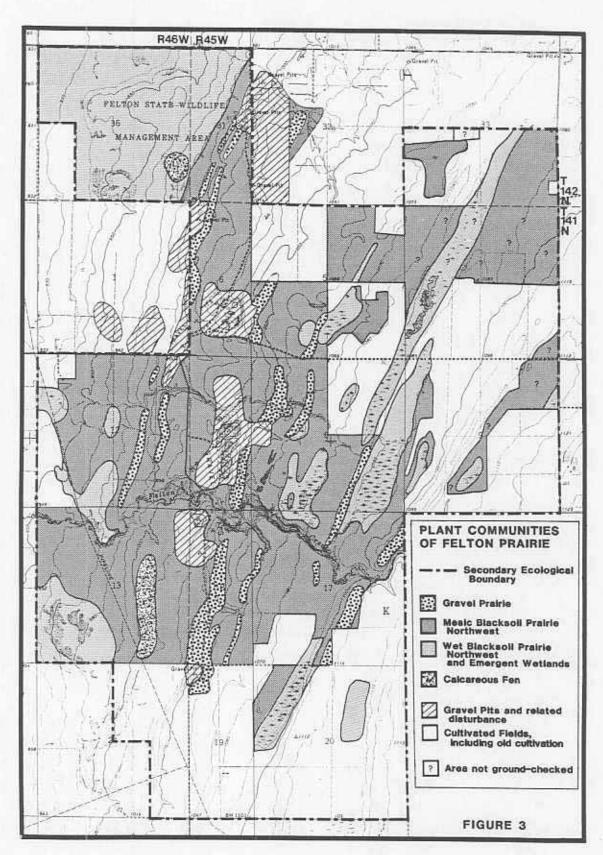
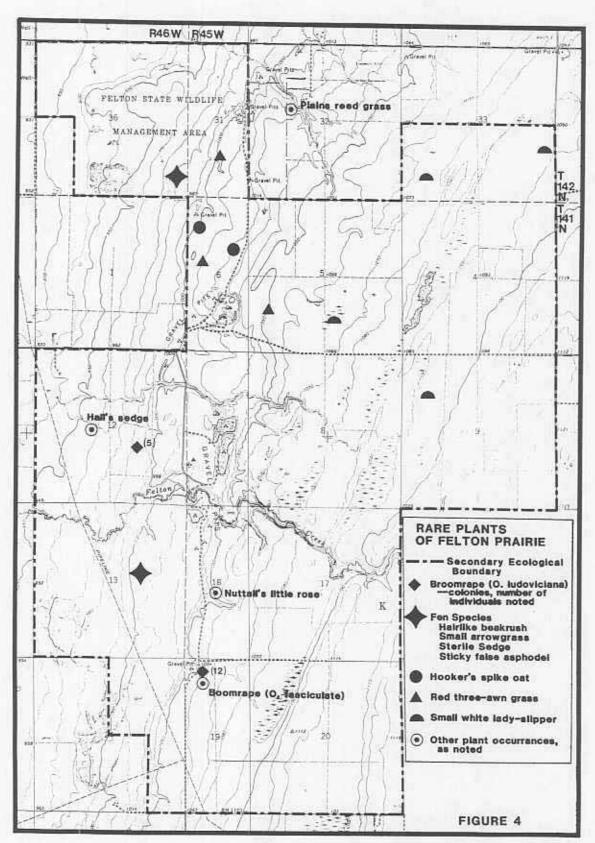
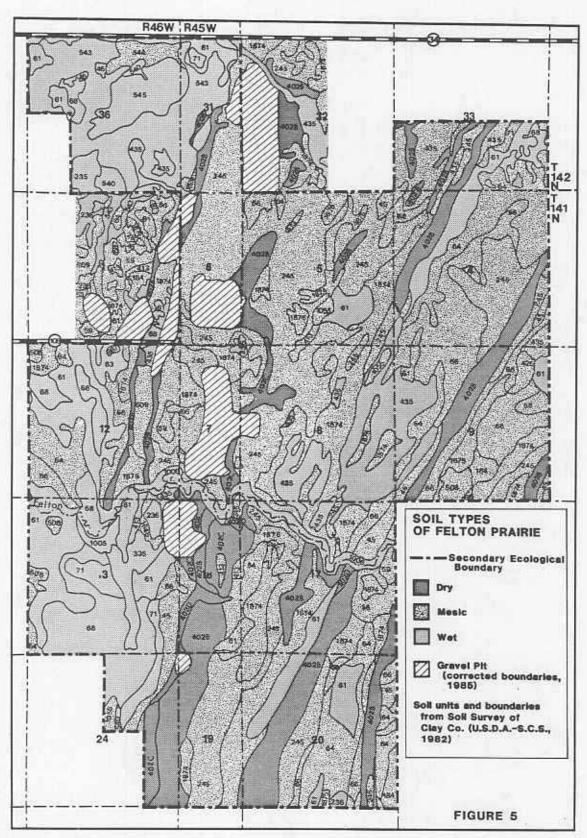
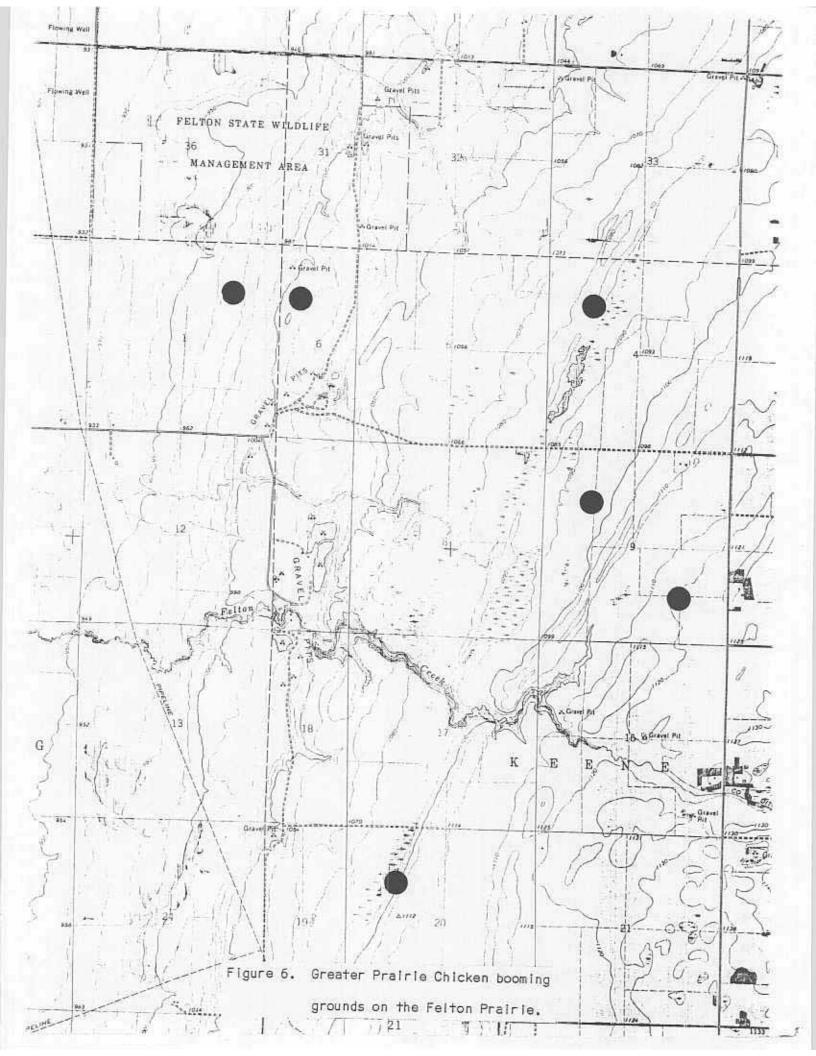


Figure 2. Ownership of tracts at Felton Prairie.









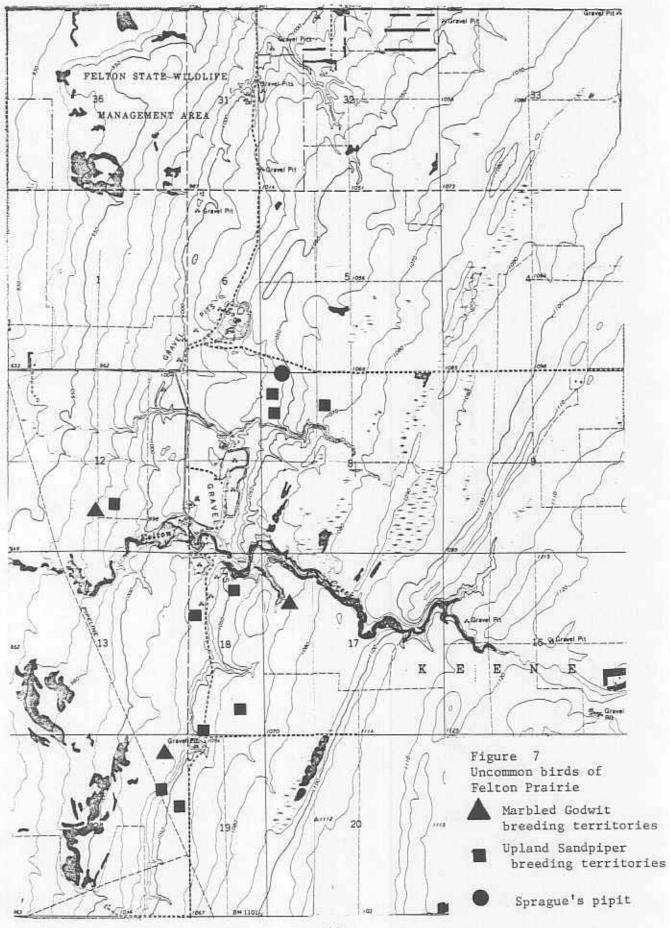




Figure 9. Breeding distribution of the Baird's Sparrow.



Figure 10. Breeding distribution of the Chestnut-collared Longspur.

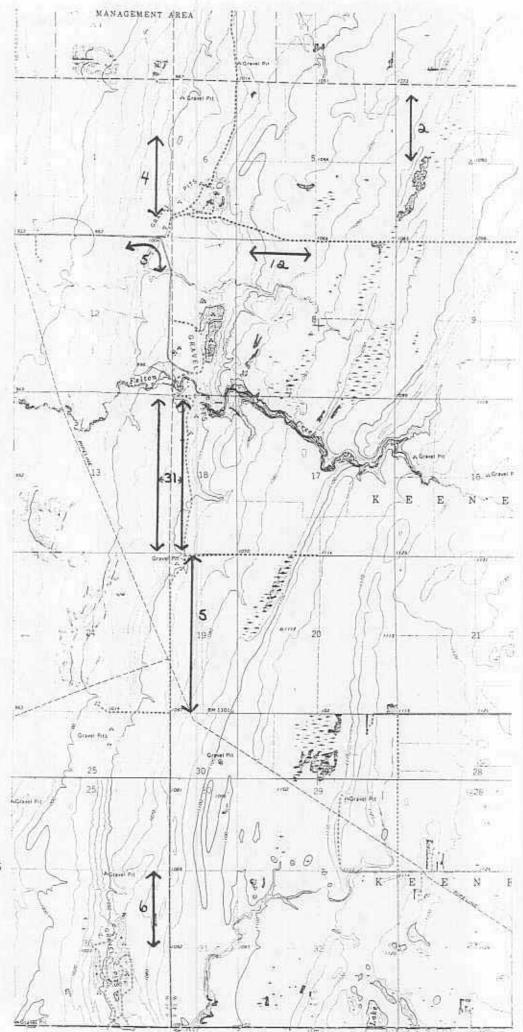


Figure 11.

Distribution of Chestnut-collared Longspurs on the Felton Prairie as delineated by Eckert (1980).

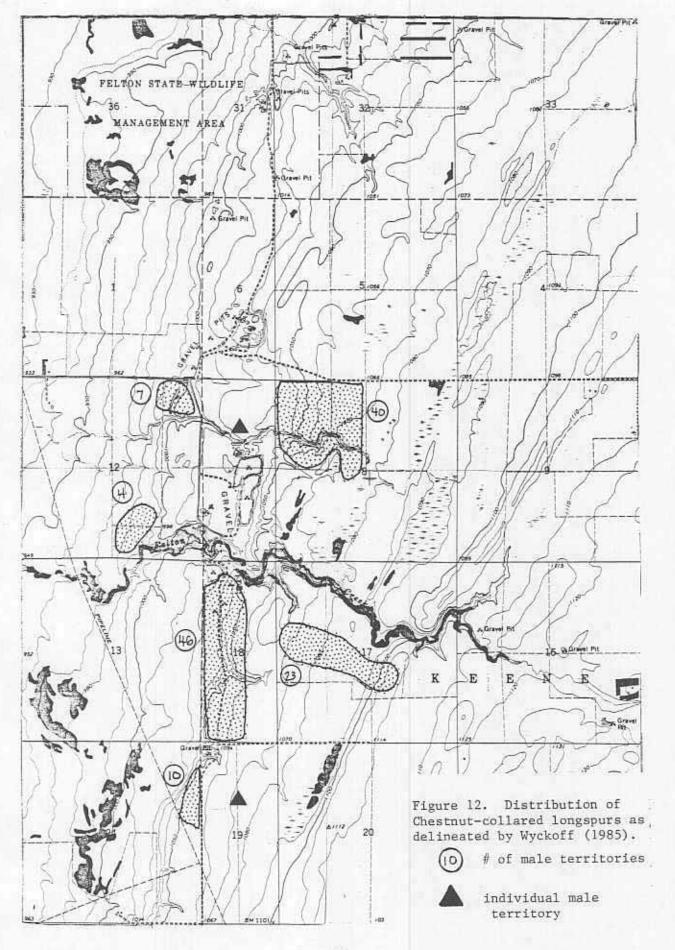
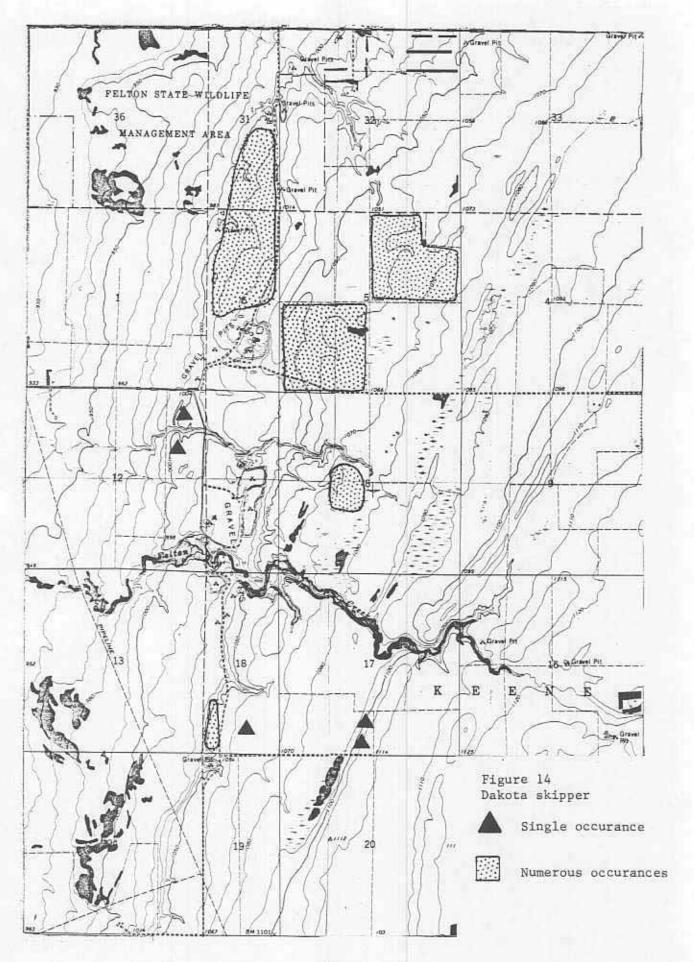
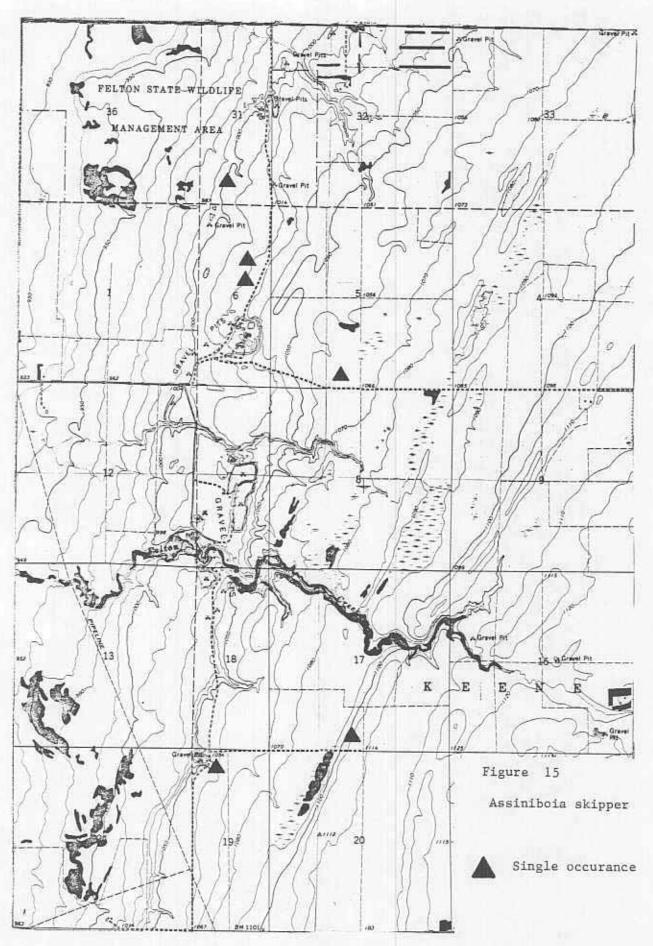
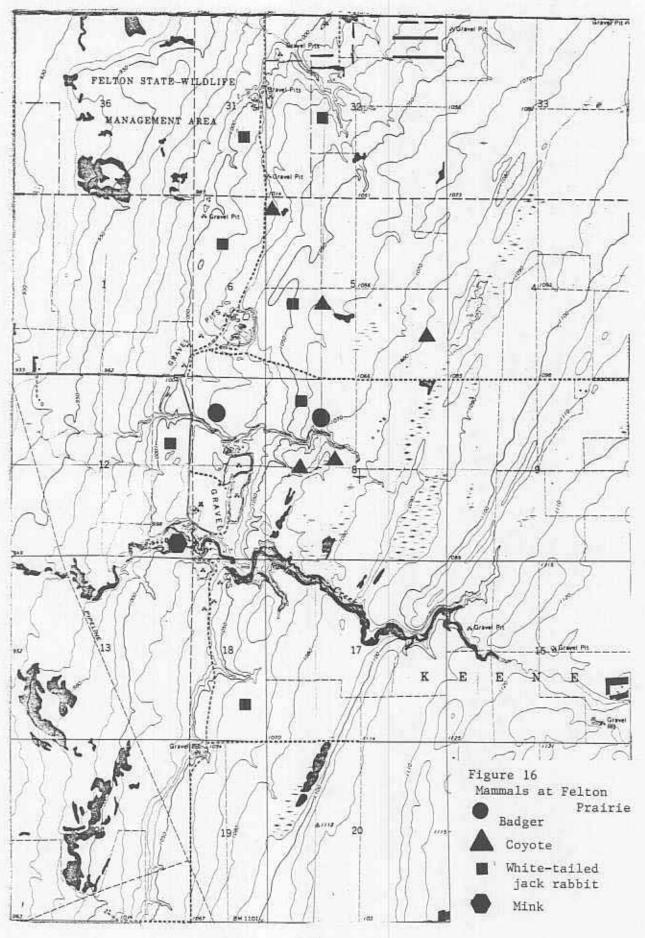


Figure 13 removed from this document to protect populations of Uhler's Arctic.







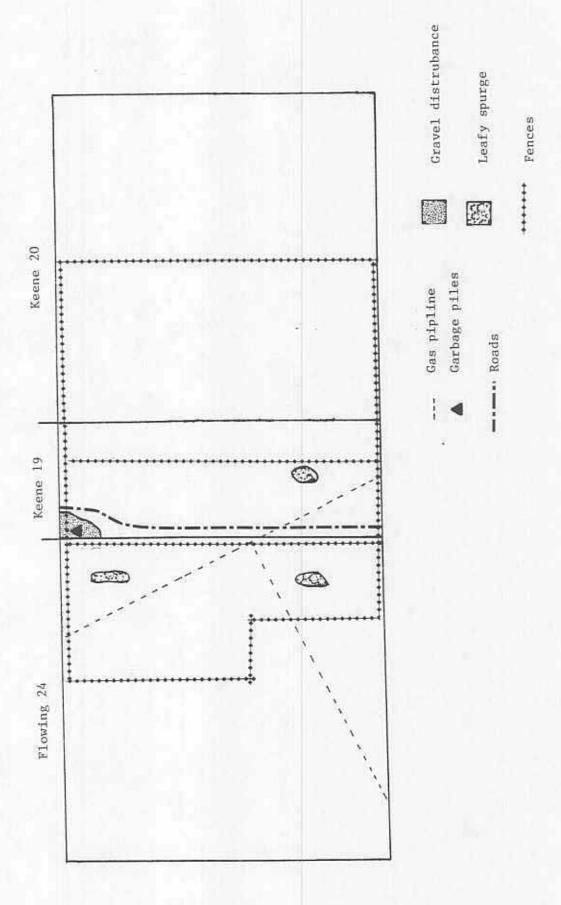


Figure 17. Flowing 24, Keene 19, Keene 20

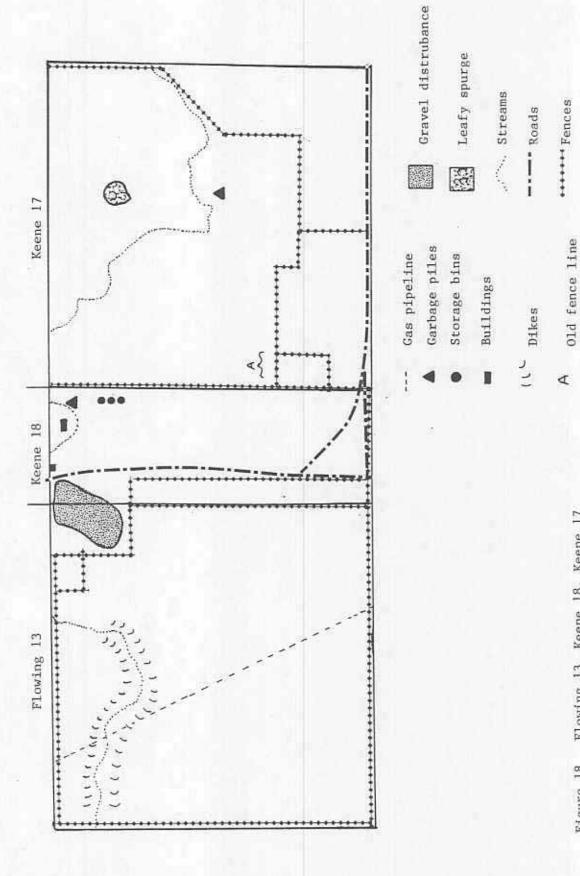
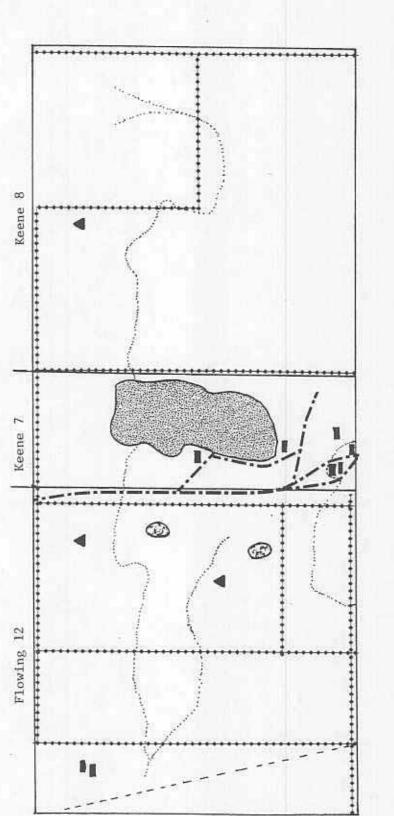


Figure 18. Flowing 13, Keene 18, Keene 17



Gravel disturbance

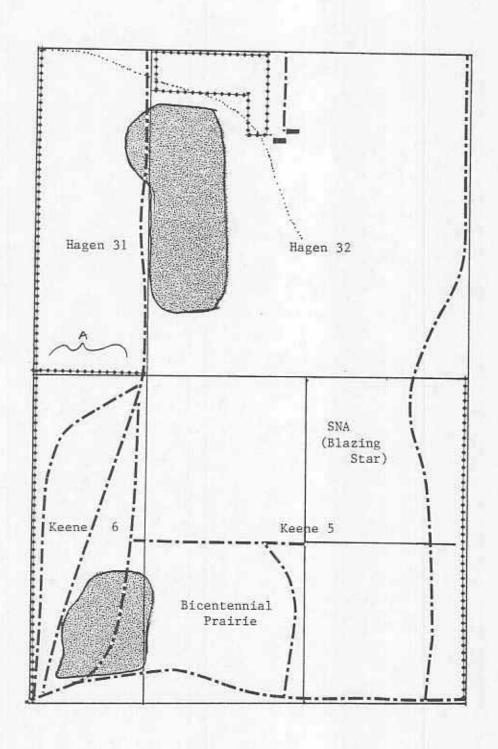
Garbage piles

Buildings

Roads

---- Gas pipeline

Figure 19. Flowing 12, Keene 7, Keene 8



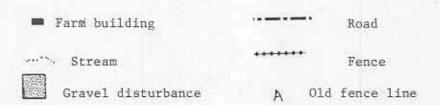


Figure 20. Keene 5, Keene 6, Hagen 31, Hagen 32.

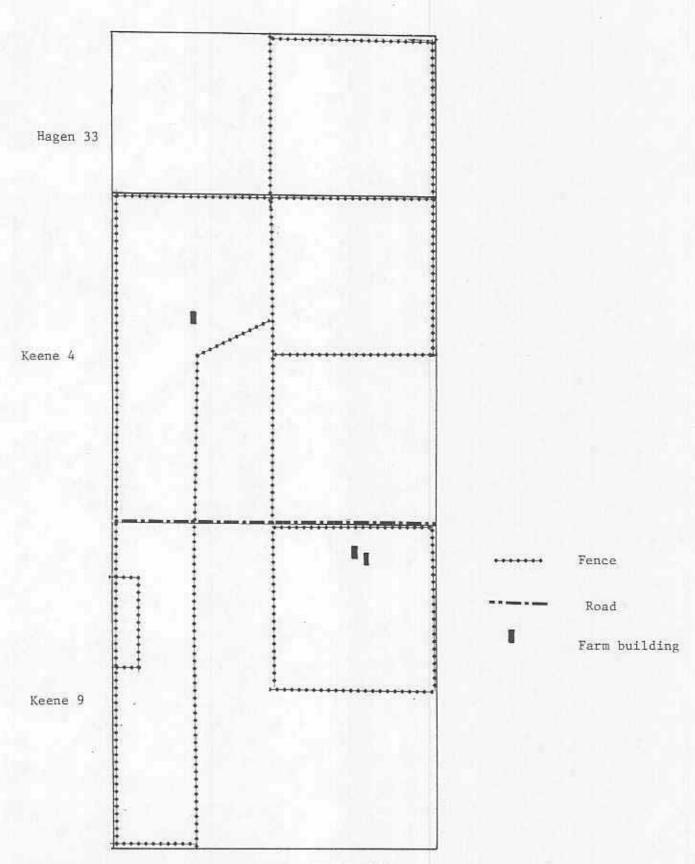


Figure 21. Keene 4, Keene 9, Hagen 33 (S 1/2)